A state of the sta 4 . : المراجع المراجع and the second second * * * * * . . . * 1 1 GEOLOGY الوار وحاله الوارد والموجد معالمه المحالي المراجع a baran yang Baran yang baran sa kana sa baran 🙆 🌮 🔭 🖉 🖓 THE CASTLEBAR STRCLINE. a she ha ha a she ha she ha ha ha h 00. XAY0. at the state

JOHN E. BRINDLE

ProQuest Number: 13849093

All rights reserved

INFORMATION TO ALL USERS The quality of this reproduction is dependent upon the quality of the copy submitted.

In the unlikely event that the author did not send a complete manuscript and there are missing pages, these will be noted. Also, if material had to be removed, a note will indicate the deletion.



ProQuest 13849093

Published by ProQuest LLC (2019). Copyright of the Dissertation is held by the Author.

All rights reserved. This work is protected against unauthorized copying under Title 17, United States Code Microform Edition © ProQuest LLC.

> ProQuest LLC. 789 East Eisenhower Parkway P.O. Box 1346 Ann Arbor, MI 48106 – 1346

CONTENTS

		Page			
I	INTRODUCTION	1			
II .	HISTORY OF RESEARCH	5			
III	THE LOWER SERIES - CARBONIFEROUS LIMESTONE				
	(a) General Succession	8			
	(b) Basal Sandstone	9			
	(c) Lough Akeel Oolite	13			
	(d) Castlebar River Limestone	19			
	(e) Aille Limestone	23			
	(f) Barney Limestone	35			
	(g) Ballyhean Oolite	43			
	(h) Ballycarra Limestone	46			
	(1) Balla Limestone	55			
	(j) Reef Limestone	62			
	(k) Strata of Uncertain Age	66			
IV	THE UPPER SERIES - SHALES AND SANDSTONES				
	(a) General Succession	67			
	(b) Shales	69			
	(c) Sandstones	77			
V	THE AGE OF THE STRATA	80			
VI	THE SILLS	84			
VII	STRUCTURE				
	(a) General	87			
	(b) The Faulting	89			
	(c) The Folding	92			
VIII	HISTORY OF DEPOSITION	94			
IX	ACKNOWLEDGEMENTS	9 9			
X	REFERENCES	100			

FIGURES

Opposite page

Figure	1.	Outline map of the Geology of part	
		of North-West Ireland	1
Figure	2.	Vertical Section of the Carboniferous	
		rocks of the Castlebar Syncline	8
Figure	3.	Geological sketch-map of the area	
		between Ballyhean and Killavally	29
Figure	4.	Geological sketch-map of the area	
		between Manulla and Manulla Hill	62
Figure	5.	Reconstructed section of the rocks of	
		the Upper Series, on an EW. line $\frac{1}{4}$	
		mile south of Manulla	67
Figure	6.	Structural map of the Castlebar	
		Syncline showing fold-axes and faults	87

Geological Map of the Castlebar Syncline, Co. Mayo. Scale: 1 inch to 1 mile; and Sections across the Castlebar Syncline.....Inside back cover

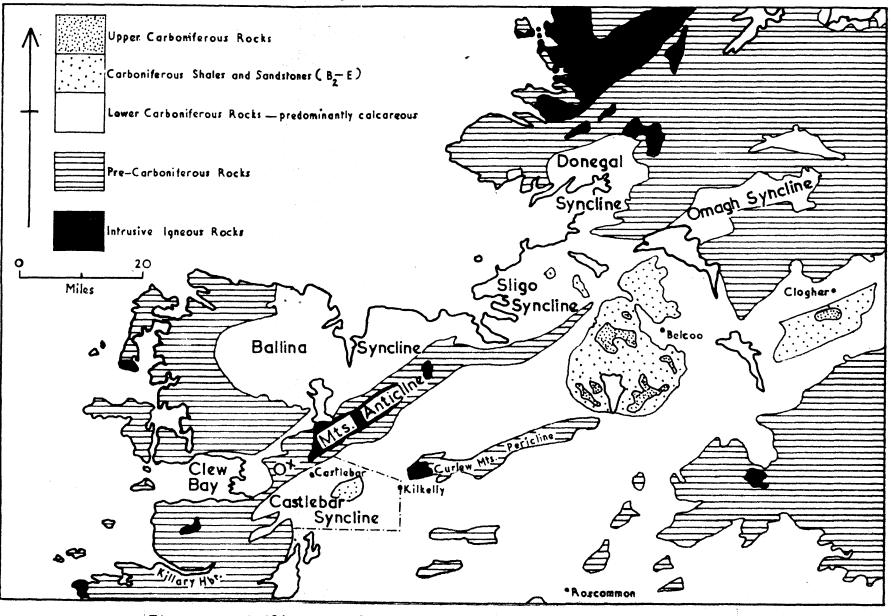


Figure 1. Outline map of the Geology of part of North-West Ireland

.

I. INTRODUCTION

The Castlebar syncline of Carboniferous rocks lies in the southern half of County Mayo, Eire, and forms a variably pitching downfold between the Ox Mountains anticline, and an echeloned extension of the Curlew Mountains pericline. The area mapped includes the Carboniferous rocks of the upper valleys of the Aille and Derrycraff rivers west of the Partry Mountains (Fig. 1. opposite).

The area, which is approximately 200 square miles in extent, is on Irish Ordnance Survey One-inch Sheets 74, 75, 76, 84, 85 and 86; and Six-inch Sheets Mayo 69-72, 77-81, 88-92, 98, 99 and 108.

Castlebar, the county town, is on the syncline near its northern edge.

The Carboniferous rocks lie everywhere with unconformity on a basement which is composed of the metamorphic rocks of the Ox Mountains and Partry Mountains, and the Devonian red sandstones and conglomerates of the western part of the Ox Mountains.

Two series of Carboniferous rocks are present: 1. A lower series, which, with the exception of a thin sandstone at the base, consists almost wholly of limestones, and reaches a thickness of approximately 2,000 feet. The limestones are all fossiliferous, and it seems probable from comparison with other areas that the whole thickness of the lower series, including the basal sandstone, was laid down in Visean times.

2. An upper series, which lies with an abrupt disconformable junction on the highest beds of the lower series in the eastcentral part of the area, and consists of sandstones and shales /of Upper

(1)

of Upper Bollandian and Lower Namurian age. The total remaining thickness ranges from approximately 800 feet in the west of the outcrop (where the succession, with the exception of 100 feet of shales and mudstone at the base, is wholly of grits and sandstones), to approximately 1,100 feet in the east, where the total thickness is made up of shales, mudstones and rare siltstones.

No beds younger in age than Carboniferous are present on the area. The folding and faulting of the area are of Hercynian age. Over most of the area both folding and faulting show a general Caledonoid trend, parallel to the direction of the Ox Mountain and Curlew Mountain axes, probably reflecting structures in the underlying Pre-Carboniferous basement rocks. In the country south-east of Ballyhean, south of the Ballyhean-Bohola faultline, the folding swings round from a NE.-SW. to a N.-S. direction, parallel to the axis of the Partry Mountains. East of the Partry Mountains a N.-S. fault throws down the Carboniferous rocks on its eastern side.

The topography of the country underlain by the basal sandstone and the limestones is gently undulating and low-lying, in contrast to the higher ground and more marked relief of the surrounding older rocks of the Ox and Partry Mountains. By far the greater part of the area where rocks of the lower series crop out lies between 100 feet and 300 feet above sea-level, and there are considerable tracts of ground above the 300 foot contour only south of Aghagower and in the valleys of the Upper Aille and Derrycraff Rivers; between Drunganagh and Bohola, immediately north of the Manulla fault; and in the region of Knock and Kilkelly - perhaps due to an exceptionally thick cover of glacial drift.

/By contrast,

(2)

By contrast, most of the area underlain by Upper Bollandian and Lower Namurian strata is over 300 feet above sea-level. In the east the shales form a north-south ridge which rises to a height of over 800 feet, the sandstones of the west make up a less elevated hill rising to over 600 feet. Relative to the rest of the area, the part underlain by rocks of the upper series is one of marked relief with steep scarps and deep gullies where the streams have cut into the soft shale beds - erosional features which form a marked contrast to the gentle slopes and wide, flat valleys of the lower, mainly limestone, country.

The area as a whole is drained by four major river systems. 1. The greater part of the area forms part of the catchment area of the River Moy. With the exception of the small, swift streams which descend from the high-ground area of the Bollandian and Namurian rocks, it is a region of characteristically slow and meandering rivers. Areas of still water are very numerous.

2. The extreme south-western tip of the area, is drained by the Derrycraff River, a tributary of the Erriff.

3. The Corveagh-Aghagower region is drained by the Carrowbeg River.

4. Much of the south-western part of the area forms part of the Lough Carra-Lough Mask drainage area. The Aille River flows underground for two and a half miles of its course south of Aille, and there is much obvious underground drainage in the region of Ballyhean.

Glaciation has left a thick cover of drift over most of the area, occasionally completely obscuring the exact nature of the underlying rock. Much of the drift is boulder clay, containing /well-rounded

(3)

well-rounded fragments of the local rocks, but in the region south-west of Aghagower there are large areas where the drift consists mainly of fine sand. Drumlins are a common feature of the landscape.

In the extreme east of the area, an esker ridge some thirty feet in height, runs for two miles almost due south from Kilkelly.

Nuch of both high and low ground of the area as a whole is covered by extensive peat bogs.

ajan kirjak militarikis peterkis peterki pana seji kanda kangenda kangenda kangenda. Berkeni kirjak ne en elementa sejintari da masa tinan kana sejintari kangen da kangenda kangenda kangenda kange

e se an independent alle setter de la service de Service de la service de

en la calence de la calencia de la c

II. HISTORY OF RESEACH

The first geological survey of this area was carried out by Richard Griffith whose "Geological Map of Ireland" was published in 1838.

In this area no differentiation was made between the Carboniferous sandstones lying beneath the "Carboniferous or Mountain Limestone" and the sandstones and shales, also of Carboniferous age, lying on the limestone, both being classed as "Yellow Sandstone and Conglomerate". The basal Carboniferous sandstone is depicted as a discontinuous deposit, overstepped by the succeeding limestone. The lower two-thirds of the sandstones of the south-west of the area are classed as "Old Red Sandstone and Sandstone Conglomerate", and the Carboniferous sandstones and limestones of Sraheen and Derrycraff become outliers of the main syncline.

The "Carboniferous or Mountain Limestone", ("including the Lower Limestone, Calp or black Shale and the Upper Limestone"), is shown as continuous with the limestones of the Clew Bay area, the two being connected by a mile-wide outcrop across the axis of the Ox Mountains 3 miles east of Westport.

Griffith purposely omitted minor intrusions from his map, and no igneous rocks are shown in this area.

A NE.-SW. fault south of Derrycraff, some 5 miles in length, may be inferred from the map.

On J. B. Jukes's "Geological Map of Ireland" of 1867, the basal Carboniferous sandstone of this area, except in the region of Kilkelly, is referred to the Old Red Sandstone series. The limestones are correctly termed "Carboniferous limestone", but the Bollandian-Namurian strata are classified as "Coal measures". /The Castlebar

(5)

The Castlebar and Derrycoosh sills are marked.

The area was mapped by the Geological Survey of Ireland between the years 1860 and 1870 when the following succession of strata was established:

Coal Measures	1,000 feet
Cherty (Manulla) Limestones	200 feet
Main Limestone	1,200-1,400 feet
Calp	
Carboniferous Basal Limestone	100 feet
Carboniferous Basal Sandstone	150 feet

A fault, downthrown on the north-western side was postulated along the line Derrinkee-Killavally-Ballyhean, running further The Survey, however, were of the opinion to the north-east. that no fault was necessary south of the "Coal Measures". They assumed a ridge of sandstone drift at Ballinamore, south-west of the "Coal Measures", to be "Carboniferous Basal Sandstone" in situ: and that the average dip between this point and the edge of the "Coal Measures" to be 40 to 45 degrees in a north-westerly This allowed the whole 1,700 feet of their succession direction. to be accommodated between Ballinamore and the edge of the "Coal Measures". No other faults appear on the Survey map. The "Coal Measures" extend too far to the north-west, (where the junction with the limestone was thought to be a conformable one).

The area appears on the map which forms part of Kinahan's "Manual of the Geology of Ireland", published in 1878.

Hull's "Physical Geology and Geography of Ireland", also published in 1878, contains a small scale map which ignores both basal sandstone and "Coal Measures". Hull divides the Carboniferous Limestones into

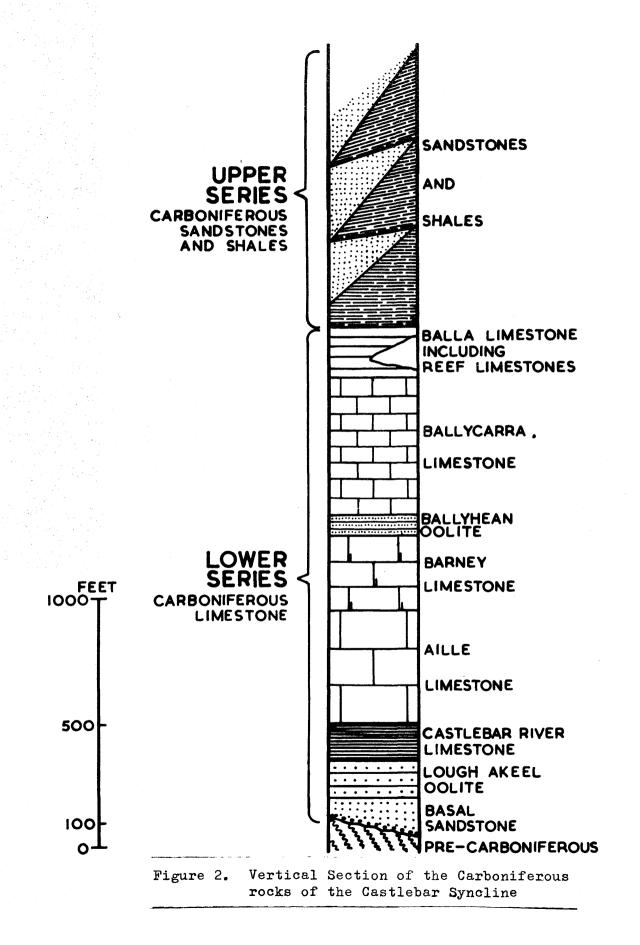
/Upper

(6)

Upper Limestones Calp

Lower Limestones

a scheme which however admirable elsewhere, cannot be extended into the area under discussion.



III. THE LOWER SERIES - CARBONIFEROUS LIMESTONE

(a) GENERAL SUCCESSION

The conformable sequence of about 2,000 feet of predominantly calcareous, Visean strata which make up the Lower Series, is divisible on lithological and faunal grounds into a series of well-defined groups (Fig. 2. opposite).

The lowest beds, which rest unconformably on the metamorphic and Old Red Sandstone rocks of the basement, consist of a few feet of quartz conglomerate overlain by a varying thickness of sandstones. The sandstones pass upwards into sandy colites which have quartz-pebble beds at their base in the north-east of the The Castlebar River Limestone is a shaly fine-grained area. deposit of calcite-mudstones with "mud-pellets" and fine-grained organic-fragmental limestones. Following on the Castlebar River Limestone lies about 1,400 feet of massive well-bedded. richly fossiliferous, crinoidal limestones, broken only by the relatively minor intercalations of the Ballyhean Oolite (about 80 feet thick) and about 30 feet of shaly, black, mud-pellet limestones about 50 feet above the base of the Ballycarra Limestone. The Balla Limestone is a shallow-water deposit of calcitemudstones, "mud-pellet" limestones, fine-grained organicfragmental limestones, shales and colites, and includes a development of reef limestone.

The lowermost, non-calcareous, mudstones and shales of the Upper Series lie with an abrupt junction, and evident disconformity, on the Balla Limestone.

(8)

(b) BASAL SANDSTONE

The Basal Sandstone, which varies in thickness from about 80 to 150 feet, is everywhere unconformable on the underlying rocks. At no locality is the actual base of the Carboniferous seen. The mapped junction between the sandstone and the basement rocks is everywhere an obvious unconformity, except where it is faulted south of Corveagh and on the southern side of the valleys of the Derrycraff and Upper Aille Rivers. The sandstone is readily subject to erosion, due in part perhaps to possible decalcification, and its outcrop is marked by areas of low marshy ground, often recognised by strike streams and glacial lakes.

Almost everywhere the sandstone has at its base beds of quartz conglomerate of an estimated thickness of up to 15 feet. This conglomerate consists of partly rounded pebbles of pink and white quartz, up to 4 inches in diameter, set in an ill-sorted sandy matrix of sub-angular grains of quartz and felspars. Felspars mainly microcline, are present in minor amounts only. A small exposure of this conglomerate occurs 300 yards northwest of Tucker's Lough, $\frac{12}{5}$ miles north of Castlebar, and a bed of similar conglomerate 3 feet in thickness (underlying 2 feet of sandstone) is seen by the side of the road 1 mile south-southeast of Killavally.

Elsewhere the conglomerate occurs in the glacial drift overlying the lower beds of the Basal Sandstone. Especially notable examples are several boulders each 8 to 10 feet in diameter at Cloghan Bridge, 2 miles west-south-west of Aghagower. Pebbles of quartz up to $1\frac{1}{2}$ inches in diameter, occurring both isolated and in lenses up to 8 feet long by a foot in thickness, are a /common

(9)

common feature of the lowermost 20 to 30 feet of sandstones overlying the conglomerate.

The sandstone itself, on the northern, western and southwestern sides of the syncline, is a well-bedded and jointed rock. having a general lateral and vertical uniformity. The beds range from a foot to four feet in thickness. There are no shale bands or shale partings. No graded-bedding, current-bedding, or slumped-bedding features were observed. The bedding surfaces are gently undulose, but reveal no trace of ripple-marks. Fresh specimens of the sandstone vary in colour from a pale cream to a pinkish-mauve, but at some localities in the south-west of the area the rock is of a richer, reddish hue. Weathering produces a brown or black outer layer on all varieties.

The sandstone is a fine-grained and, except for the rock at one exposure north of Turlough, an ill-sorted sediment. The grains in those beds without quartz pebbles rarely reach 1 mm. in Thin sections reveal the rock to be made up of subsize. angular grains of quartz and felspars, with minor amounts of mica and ore minerals. Quartz makes up at least 90% of the rock in all sections studied. Sandstones from the valleys of the Upper Aille and Derrycraff Rivers contain fragments of the underlying The majority of the quartz grains are cracked slaty schists. and exhibit undulose extinction. The felspar content is made up of orthoclase, microperthite, microcline and sodic plagioclase. In most sections the microcline is little altered, but the other felspars sometimes show kaolinisation and sericitisation. Muscovite and weakly-pleochroic, chloritised, biotite are present Iron ore in the form of small crystals of in all sections. The red colouration of some specimens is magnetite is common. seen to be due to the presence of haematite.

/The interstitial

The interstitial cement varies between clay minerals, resulting from the breakdown of the felspars, and limonite, often both cements are present in one thin section. The micas tend to wrap round the grains of quartz and felspar, and the quartz grains sometimes carry a partial coating of iron oxide. The uppermost 10 to 20 feet of the sandstones contain a small quantity of crystalline calcite as cementing material.

Six feet of a finer grained sandstone interbedded in sandstones of the type described above are exposed in the mill lade a little north of the dolerite sill, 2 miles north of Turlough. This is a well-sorted rock, the average grain-size is 0.1 mm., individual grains rarely reaching 0.2 mm. in size. Thin sections reveal that the rock is made up largely of angular grains of quartz set in a matrix of clay minerals with scattered flakes of muscovite mica. Very rare angular grains of unaltered microcline are the only felspars present.

The sandstones of the western tip of the Curlew Mountains west of Kilkelly are fine-grained, well-bedded sandstones of a pale colour, but exhibiting a marked iron-staining when weathered. The rock is ill-sorted, and the grains range in size up to 1 mm. Rocks from the outcrop 3 miles west of Kilkelly closely resemble those of the outcrops along the northern and western perimeters of the syncline, but the exposure 1 mile west of Kilkelly is of flaggy micaceous sandstones. Here the rock has thin bands rich in mica every few inches throughout its exposed thickness of 5 feet. Due to parting on these mica-rich beds the rock weathers into flags a few inches in thickness and a few square Apart from these mica-rich layers thin sections feet in area. reveal the rock to be petrographically very like that of the outcrops on the northern and western sides of the syncline.

/Muscovite

(11)

Muscovite is the principal mica present in the mica-rich bands, with smaller amounts of weakly-pleochroic chloritised biotite.

North and north-east of Castlebar the gradual passage of the Basal Sandstone into the lowest pebble beds of the overlying Lough Akeel Colite is well exposed, the exposures at Sion Hill 1 mile north of Castlebar being typical. Here fine-grained Basal sandstones pass upwards into the pebbly limestones with a The sandstones are gradual upward increase in grain-size. partially cemented with crystalline calcite and weather easily to a friable condition. They contain specimens of bellerophontids up to 3 inches in diameter together with a sparse fauna of foraminifera. Solution of the bellerophontid shells and subsequent recrystallization of calcite in the moulds render a closer identification impossible. These were the only fossils found in the Basal Sandstone.

In view of the presence of these fossils in the upper beds of the Basal Sandstone, the absence throughout its thickness of any features suggesting a terrestrial or deltaic environment, and the undoubted marine origin of the rest of the Carboniferous Limestone succession, a marine origin is ascribed to the Basal Sandstone.

The transgression of the Carboniferous sea into the area appears to have been rapid, though the partly rounded nature of the pebbles of the basal conglomerate suggest coastal reworking of the sediments. The pebble beds in the sandstone are indications of a shallow-water origin and the nature of the succeeding shallow-water pebbly colitic limestones appears to confirm that the Basal Sandstone was laid down also in fairly shallow-water, probably under conditions of relatively slow and uniform deposition.

(12)

(c) LOUGH AKEEL OOLITE

The 150 foot thick Lough Akeel Oolite, the lowest group of the limestone series, exhibits some variation in rock-type both laterally and vertically. The most frequent rock-type of the main outcrop is a fine-grained oolitic limestone, usually pale blue in colour and containing, on average, approximately 5% of non-calcareous sandy material. The latter consists of small sub-angular grains, most of which are quartz and the rest mainly alkaline felspars.

The limestone is well-bedded and massive, the beds varying from 3 to 8 feet in thickness and lacking shale partings. Current-bedding is characteristic and strikingly demonstrated by the quartz particles on vertical or steeply-inclined faces, which are left standing proud of the general surface wherever the rock is weathered.

North and north-east of Castlebar the lower half of the group contains beds up to 2 or 3 feet in thickness of quartz grit and quartz pebbles set in calcareous cement. Two such developments are seen in the quarry at Lough Akeel $2\frac{1}{2}$ miles north-east of Castlebar, which is the finest exposure in limestones of this horizon. Here a succession of about 60 feet of typical colitic, sandy, current-bedded limestones, is exposed on the eastern, (north-south), face of the quarry.

The succession is .-

ft. ins.

.8.	Pebble bed composed of angular white quartz		
	pebbles up to $l\frac{1}{2}$ inches across in a calcareous,		
	gritty matrix	1	8
7.	Sandy, pale blue colitic limestones	28	0
		/6. Peb	ble

		ft.	ine.
6.	Pebble bed composed of spheroidal pebbles of	•	
	white quartz $\frac{1}{2}$ to $\frac{1}{2}$ inch in diameter in a		
	matrix of sandy colite	2	2
5.	Sandy, pale blue oolitic limestone	17	0
4.	Pebble bed composed of angular pebbles of		
	white quartz up to $\mathbf{l}^1_{\widehat{\mathbf{z}}}$ inches across in a		
	calcareous, gritty matrix		8
3.	Sandy, pale blue oolitic limestone	3	0
2,	Sandy, blue colitic limestone with numerous		
	crinoid ossicles, rare small zaphrentoids		
	and rare athyrids		3
1.	Sandy, pale blue oolitic limestone	7	0

The pebble beds of the group become coarser and thicker north-eastwards, suggesting that the source of the pebbles lay north and east of this area. In the Strade region the pebble beds become quartz conglomerates with pebbles up to $2\frac{1}{2}$ inches in diameter set in a calcareous coment. The pebble beds may have had their origin in the anticlinal form on the Ox Mountains axis north-east of this area during early Visean times, which resulted in a thinning of the lower groups of the limestone succession at the eastern end of the Sligo syncline (Oswald 1955).

The colitic nature of the rock is not very obvious in most hand-specimens, for the rock is indurated, is fractured across the coliths (which are identical in colour with the matrix), and no coliths are loosened by fracture. (Thin sections sometimes show deformed coliths with axial ratios of 3 or 4, to 1). Nor is the fact that the rock is colitic usually emphasised in any way by weathering.

/Thin

Thin sections reveal that though the ooliths in a particular specimens are usually well-sorted, yet the average size varies quite widely from specimen to specimen between 0.1 mm. and 0.5 mm. There appears to be no regular lateral or vertical gradation in the size of the ooliths.

In the majority of specimens the coliths average 0.2 mm. to 0.3 mm. in diameter and are composed of concentric shells of calcite, each shell exhibiting a radial structure of calcite needles. Radially arranged patches of "algal dust" (Wood 1941) are seen in some coliths. The nuclei of the coliths, where observable, consists either of rounded and corroded grains of quartz, often showing undulose extinction; a similarly rounded and corroded grain of orthoclase, microcline or sodic plagioclase felspar: or occasionally a foraminiferal test. The cores of the coliths are often completely recrystallized into a single crystal of calcite, and some coliths have no recognisable nucleus. In many specimens the coliths exhibit deformation with axial ratios of up to 4 to 1. Thin sections of specimens from the exposures immediately north-west of Castlebar often reveal two sizes of colith to be present intermixed throughout the thin section: a small type, completely recrystallized, of an average diameter a little under 0.1 mm.; and a larger less numerous variety, having a diameter of approximately 0.25 mm. exhibiting a structure of concentric shells of radially disposed calcite needles.

The coliths are accompanied throughout by rounded and often highly corroded grains of quartz and felspar. The grain size of these sandy materials is closely comparable in each case with the diameter of the accompanying coliths. The quartzes are often cracked and corroded, and exhibit undulose extinction. /Orthoclase.

(15)

Orthoclase, microperthite, microcline, and sodic plagieclase felspars are present, all equally corroded, and showing replacement with calcite. Onliths and sandy materials are set in a matrix of clear crystalline calcite. In addition to the band in the Lough Akeel quarries, some specimens from Islandeady 5 miles west of Castlebar, contain a small percentage of crinoid and shell debris. These organic fragments lack colithic filming.

Thin sections of the matrix of the pebble-beds reveal illsorted, rounded and corroded grains of quartz and felspars, together with coliths up to 0.5 mm. in diameter, cemented with clear calcite.

Thin sections of the limestones of this group exposed south of Strade at the eastern end of the main outcrop, reveal alternating bands 4 mm. to 5 mm. in thickness of fine-grained oolitic limestone and finely-crystalline, "dusty", porcellanous The ooliths are usually highly deformed (with the limestone. long axes lying parallel to the bedding), and always completely recrystallized, no trace of original structure or nucleus being recognisable. The few undeformed coliths average 0.25 mm. in diameter. The colithe are accompanied by grains of quartz and felspar up to 0.3 mm. in diameter. The matrix is cryptocrystalline calcite. The bands of finely-crystalline limestone contain rare tiny angular fragments of quartz.

Thin sections of rocks from the two most westerly exposures of the main outcrop of this group, at Dooncastle $2\frac{\pi}{4}$ miles east of Westport, and on the railway at Meneen $2\frac{1}{2}$ miles east-southeast of Westport, show secondary dolomitization of both coliths and matrix. Rocks from both exposures contain a small percentage of quartz and sodic plagioclase felspar in the form of small /subangular

(16)

subangular and apparently uncorroded grains averaging 0.05 mm. in diameter. The Dooncastle rock contains recrystallized and dolomitized "ghost" coliths averaging 0.1 mm. in diameter, mostly showing slight deformation with axial ratios of 1.5 to 1. The Mensen rock is further dolomitized but the outlines of the original coliths, averaging 0.1 mm. in diameter, are still discernible.

Fine-grained, massive, well-bedded, blue, rusty weathering limestones. presumed to be of this horizon from the fact that they lie immediately. and conformably. over the Basal Sandstone. and are of no great thickness, are exposed near Sraheen and Derrycraff in the valleys of the Upper Aille River and the Derrycraff River. Thin sections of specimens reveal a fine-grained mosaic of dolomite crystals, no trace of original structure remaining. Towards the base these dolomites contain a small percentage of ouartz and alkaline felspars, occurring as small rounded grains averaging 0.1 mm, to 0.2 mm, in size. The quartz exhibits undulose extinction. Rare flakes of muscovite are present in Higher in the sequence an occasional foraminiferal one section. test, seemingly unaltered, is the only feature to break the uniformity of the dolomite mosaic. Some specimens contain appreciable quantities of limonite and haematite, usually as interstitial material between the dolomite crystals, though haematite (together with calcite) occurs in very narrow veins traversing the limestone at the exposures west of Derrycraff.

Chert is present at two exposures within 50 feet of the base of the limestone. At Sion Hill, 1 mile north of Castlebar, the development is of small, inconspicuous nodules of pale blue chert embedded in the limestone. A similar type of chert occurs in the quarry $\frac{1}{2}$ mile north of Raheens House, $2\frac{5}{4}$ miles west of /Castlebar;

(17)

Castlebar; but in a much richer development. Chert occurs in the lower 8 feet of 10 feet exposed in the form of "rafts" up to 8 feet in length and 9 inches in thickness, making up as much as 30% of the total measured thickness of the rock.

Crineid essicles were seen in the rocks of this group at Rockfield 3¹/₂ miles north-east of Castlebar, at the Lough Akeel quarry, at Islandeady 5 miles west of Castlebar, and at the exposure a few yards north of the farm at Derrycraff. Fossils are few in these limestones, both in kinds and numbers. The following are recorded:

Fauna.

Syringopora reticulata Goldfuss Small Zaphrentoids

Actinoconchus sp. Athyrids (small) Papillonaceous chonetids <u>Rhipidomella cf. michelini</u> (L'Eveille) Spiriferid <u>Schizopheria cf. resupinata</u> (Martin) Tylothyris laminosa (M'Coy)

Bellerophontids

Small, low-turreted, unidentified gastropods

(18)

(d) CASTLEBAR RIVER LIMESTONE

The rocks of this group, which is about 160 feet thick, form a marked contrast to those below, the non-calcareous terrigenous material being of mud, rather than sand, grade. The passage from the Lough Akeel Oolite is nowhere exposed. This is a relatively easily eroded group and its outcrop is marked by areas of low ground, by strike streams (of which the Castlebar River is the most notable example), and by a number of glacial lakes. Exposures of limestones of this group are frequent on the banks of the Castlebar River between Castlebar and Turlough.

The most frequent type of limestone is a very fine-grained, well-bedded, blue-black or black argillaceous limestone, usually massive but occasionally thinly-bedded. The beds range from 6 inches to 3 feet in thickness, usually, though not invariably, with intervening beds of calcareous shales up to 5 inches in thickness. At many exposures, ranging from the base to the top of the group, this is the only type of limestone present, but at several exposures on the Castlebar River, at the exposure on the railway $6\frac{1}{2}$ miles south-west of Castlebar, and in the quarry $\frac{1}{2}$ mile north-east of Killavally fine-grained dark blue limestones with finely comminuted crinoid debris occur together with the finer grained darker limestone. All the exposures showing two types of limestones are of beds in the uppermost 100 feet of the group.

At the exposures along the north crop of the group the two types of limestone alternate, usually with intervening shale beds or partings. The exposure on the Castlebar River at Ballynew $l\frac{1}{2}$ miles north-east of Castlebar is typical:-

/5. Very

	an a	ins.
5.	Very fine-grained black limestone	8
	Shale parting	
4.	Fine-grained dark blue limestone with	
	crinoid debris	6
3.	Black calcareous shale	4
2.	Very fine-grained black limestone 1	2
	Shale parting	
1.	Fine-grained dark blue limestone with	
	crinoid debrisl	8

At the quarry north-west of Killavally the lower 9 feet of 24 feet of limestone exposed are very fine-grained, blue-black, muddy limestones, and the uppermost 15 feet fine-grained dark blue limestone with finely comminuted crinoid debris. Here there is no alternation of the two types. Both occur in beds from 6 inches to 2 feet in thickness with intervening shale bands.

Wherever exposed there is no sharp junction between a shale bed and the underlying and overlying limestones, but always a gentle gradation from limestone to shale and shale to limestone.

Thin sections of the very fine-grained, muddy, black limestone reveal a very fine-grained and well-sorted fragmental limestone composed of tiny fragments of cloudy recrystallized calcite, together with foraminiferal and ostracod tests, and occasionally dark, ovoid, calcareous "mud-pellets" set in a matrix of recrystallized cloudy calcite. Tiny flakes of mica and clay minerals were observed in many sections; in others the clay content is reflected only in the general "cloudiness" and lack of perfect translucency of the section. Very fine-grained carbonaceous matter and tiny crystals of iron ore are also frequent. Some /sections

(20)

sections contain very rare tiny angular fragments of quarts. Some sections of these fine-grained dark limestones reveal a recrystallized rock often almost wholly composed of finelycrystalline calcite, little trace of the original structure remaining.

Thin sections of the fine-grained crinoidal limestones show an ill-sorted rock composed largely of comminuted organic detritus, including crinoid fragments up to 2 mm. in size, shell fragments, brachiopod spines, foraminiferal tests, and bryozoa. together with rare corroded quartz grains, set in a matrix of crystalline calcite. The crinoidal limestones from the Killavally quarry contain a small proportion of undeformed coliths. approximately 0.5 mm. in diameter, composed of concentric shells of calcite, each shell exhibiting a radial structure of calcite needles. No nuclei were observed, the core of the coliths in every case being recrystallized and occupied by a single crystal of calcite. This colitic nature is a possible result of a shallower-water environment in the Killavally area than elsewhere where limestones of this group are exposed.

The only chert seen in these limestones occurs at the exposure in the Castlebar River north of Windsor House 3 miles downstream of Castlebar. Lenses of black chert from $\frac{3}{4}$ inch to $1\frac{1}{2}$ inches in thickness and ranging from a few feet in length occupy some of the bedding planes between the limestones. They make up no more than 2% or 3% of the measured thickness.

Apart from the crinoid debris, macrofossils in the limestones and shales of this group are both sparse and scattered and they were found at a few localities only. Recognisable macrofossils are most common in the very fine-grained black limestone, occurring in their greatest numbers immediately beneath a shale bed or /parting.

(21)

parting. The only fossils found in the shales were rare ostracods.

Fauna.

Syringopora geniculata Phillips

Camarotoechia sp.

Dictyoclostus sp.

Small unidentified lamellibranchs Gastropod fragments

a with a state when the safe of

and i the second second and the second is the second second second second second second second second second s

이 너희 영화 비행 위험 이 같은 것 같아요. 한 것

and the second second

and the factor will all a graduate and the trade of the second states and

and the second second

and a state the second state of the second state of the second state of the second state of the second state of

and a market the second state of the second st

Party of a transford the state of a second state of the second sta

and a state of the second s

1 - Real and a state of the second state of th

1.1

Ostracods

一一一, 人名法法德法 建成的运行

de a co

(e) AILLE LIMESTONE

With the exception of the comparatively minor intercalation of the Ballyhean Oolite, crinoidal limestones, of which the Aille Limestone is the lowest group, occupy the next 1,400 feet - by far the greater part - of the limestone succession. The topography of the country underlain by these crinoidal limestones is one of gently-rolling low-lying plain (on which the many drumlins form the highest points), with numerous glacial lakes, and characteristically slow-flowing rivers. There is much underground drainage between Ballyhean and Aille.

The Aille Limestone, which reaches a thickness of approximately 450 feet, consists for the most part of fine-grained, darkblue, crincidal limestones. From 50 feet above the base, to the top of the group, coarse beds of crinoid debris occur, as developments from a few inches to two feet in thickness. interbedded in the limestones of the normal finer grain-size. The limestones are well-bedded and massive, the beds ranging up to 6 feet in thickness, with intervening deposits of calcareous shales, often as mere partings but occasionally as bands up to 6 inches in thickness. Little lateral variation was observed, but there is an overall increase in grain-size from the base to the top of the group, and in the higher beds the limestone becomes of a paler colour grading into the generally blue-grey limestones of the overlying Barney Limestone.

The actual base of the Aille Limestone is seen in the small quarry at Mount Gordon 1 mile south-west of Castlebar, where 2 feet of fine-grained dark blue crinoidal limestone rest on 6 feet of black muddy limestones and black shales of the Castlebar River Limestone. The crinoidal limestones contain spreading colonies /of Thysanophyllum

(23)

of Thysenophyllum pseudovermiculare (M*Coy), in position of growth, up to 14 feet in diameter and a foot in height. Between the spreading corallites the limestone is a very finegrained black type, greatly resembling the limestone of the underlying beds of the Castlebar River Limestone, and appears to represent an original mud trapped by the branches of the coral which presumably prevented its being swept away. This very fine-grained black limestone, which stands out in marked contrast to the surrounding crinoidal limestone, contains a rich fauna of athyrid and spiriferid brachiopods. Apart from the crinoid debris, recognisable macrofossils are absent from the surrounding Thin sections of the crinoidal limestones crinoidal limestone. reveal an ill-sorted rock composed of crinoid and shell debris averaging under 0.5 mm. in diameter. together with coliths. foraminifera, and a small percentage of rounded and corroded grains of quartz up to 0.4 mm. in diameter. The ooliths, which are not obvious in hand-specimen, make up about a quarter to one They average 0.3 mm. to 0.4 mm. in size and third of the rock. Their structure is one of concentric shells show no deformation. composed of radially arranged calcite needles. The nucleus. where observable, is a tiny grain of quartz or a foraminiferal Often no nucleus is seen, the core of the colith being test. recrystallized and occupied by a single crystal of calcite.

This colitic limestone at the base of the group may be only locally developed. It is not possible to trace it laterally as no other exposures exist of the extreme base of the group. Even if laterally constant it can only be a thin development as 10 feet of limestones exposed in a small quarry half a mile westsouth-west of Mount Gordon are only about 20 feet higher in the succession, and these are well-bedded, massive, fine-grained, /dark-blue

(24)

dark-blue crinoidal limestones (with infrequent shale partings), completely lacking in coliths.

ł

The Aille Limestone is well exposed in the Castlebar district, between Castlebar and Bohola, and in the country around Aille and Killavally in the west of the area. Between Castlebar and Aille exposures are few due to the thick cover of glacial drift and peat bogs.

Numerous exposures of limestones from 30 to 150 feet above the base of the group occur east and west of Castlebar on the north-facing scarp overlooking the valley of the Castlebar River. where the rock has been extensively quarried. Typical of these exposures is the quarry at Fortlawn, & mile east of Castlebar, where 12 feet of well-bedded, fine-grained, dark blue crinoidal limestones are exposed approximately 100 feet above the base of The limestone beds are from 3 to 4 feet in thickness the group. and are divided by thin shale partings. The fauna includes caniniids, clisiophyllids, Michelinia, large chonetids, echinoconchids, large orthotetids and spiriferids. The highest concentration of recognisable macrofossils occurs on the uppermost bedding plane of each limestone bed immediately underlying the shale parting - into which the larger specimens project. This concentration of fossils on the bedding plane immediately underlying a shale bed or parting is a common feature in all the crinoidal limestones of the area including the Barney and Ballycarra Limestones.

Limestones about 250 feet above the base of the group are well exposed in the quarry 1 mile east-south-east of Ballyvary. Here 16 feet of well-bedded, fine-grained highly fossiliferous dark-blue crinoidal limestones are exposed in eight beds. The lowermost four beds are each about three feet in thickness and /are divided

(25)

are divided by shale partings, but the four upper beds are only about a foot each in thickness and the intervening shales range from an inch to four inches in thickness. A 2 foot bed of very coarse crincidal limestone occurs 7 feet above the base of the exposed rocks. This coarse band is extremely rich in corals and brachiopods, even more so than the rest of the limestones. Lithostrotiontid and clisiophyllid corals are common throughout, and caniniid and zaphrentoid corals are frequent in the uppermost 4 feet of limestone, being in their highest concentration immediately beneath each shale bed. Echinoconchids, linoproductids, productids, pustulids and spiriferids are common.

Limestones from about 300 to 350 feet above the base of the group contain a greater proportion of earthy and shaly beds than has been observed elsewhere within the group. A good exposure is that on the railway $1\frac{1}{2}$ miles south-east of Castlebar where the following succession is exposed:-

		ft.	ins.
11.	Fine-grained, blue-grey crinoidal limestone	7	0
10.	Heavily weathered shaly blue-black crinoidal		
	limestone		4
9.	Fine-grained, dark blue crinoidal limestone		8
8.	Shaly blue-black crinoidal limestone		2
7.	Fine-grained, dark grey crinoidal limestone	2	0
6.	Black calcareous shale		3
5.	Fine-grained, grey crinoidal limestone	1	2
4.	Earthy, black crinoidal limestone		6
3.	Fine-grained dark blue crinoidal limestone	2	6
2.	Earthy, black crinoidal limestone		2
1.	Fine-grained blue-grey crinoidal limestone	•	6

The most

The most frequent fossils in these rocks are <u>Echinoconchus</u> elegans (N'Coy) in the earthy and shaly beds together with <u>Lithostrotion of. martini</u> Ed. and H., and <u>L. cf. phillipsi</u> Ed. and H., in the fine-grained crinoidal limestones. Similar rocks are exposed at Aghadrinagh House 2 miles south-southwest of Castlebar. Here they are overlain by massive grey crinoidal limestones, (with beds of coarse crinoidal debris), containing a rich fauna including fasciculate lithostrotiontids, large caniniids, large pustulids, linoproductids, spiriferids and gastropod fragments.

The deepened bed of the Manulla River at Gneeve 5 miles east of Castlebar affords a section through 50 feet of limestones ranging from about 350 to 400 feet above the base of the group. These are dark blue and grey-blue massively bedded orinoidal limestones in beds up to 6 feet in thickness with thin shale partings and infrequent beds up to a foot in thickness of coarse crinoid debris. The commonest fossils are species of fasciculate lithostrotiontids, caniniids, productids, linoproductids, pustulids and echinoconchids. Similar limestones are revealed in many small exposures in stream-valleys between Gneeve and Bohola.

Exposures of the uppermost 50 feet of the group are seen in the valleys of the streams $2\frac{1}{2}$ to 3 miles south-west of Bohola and in the region south and south-east of Castlebar. In the latter district these are massive blue crinoidal limestones with occasional thin earthy beds, the latter containing small echinoconchids.

The exposures in the streams at Boleyard 22 to 3 miles south-west of Bohola are of massive, well-bedded, blue crinoidal limestones. The lower beds of the 30 to 40 feet exposed contain /bands

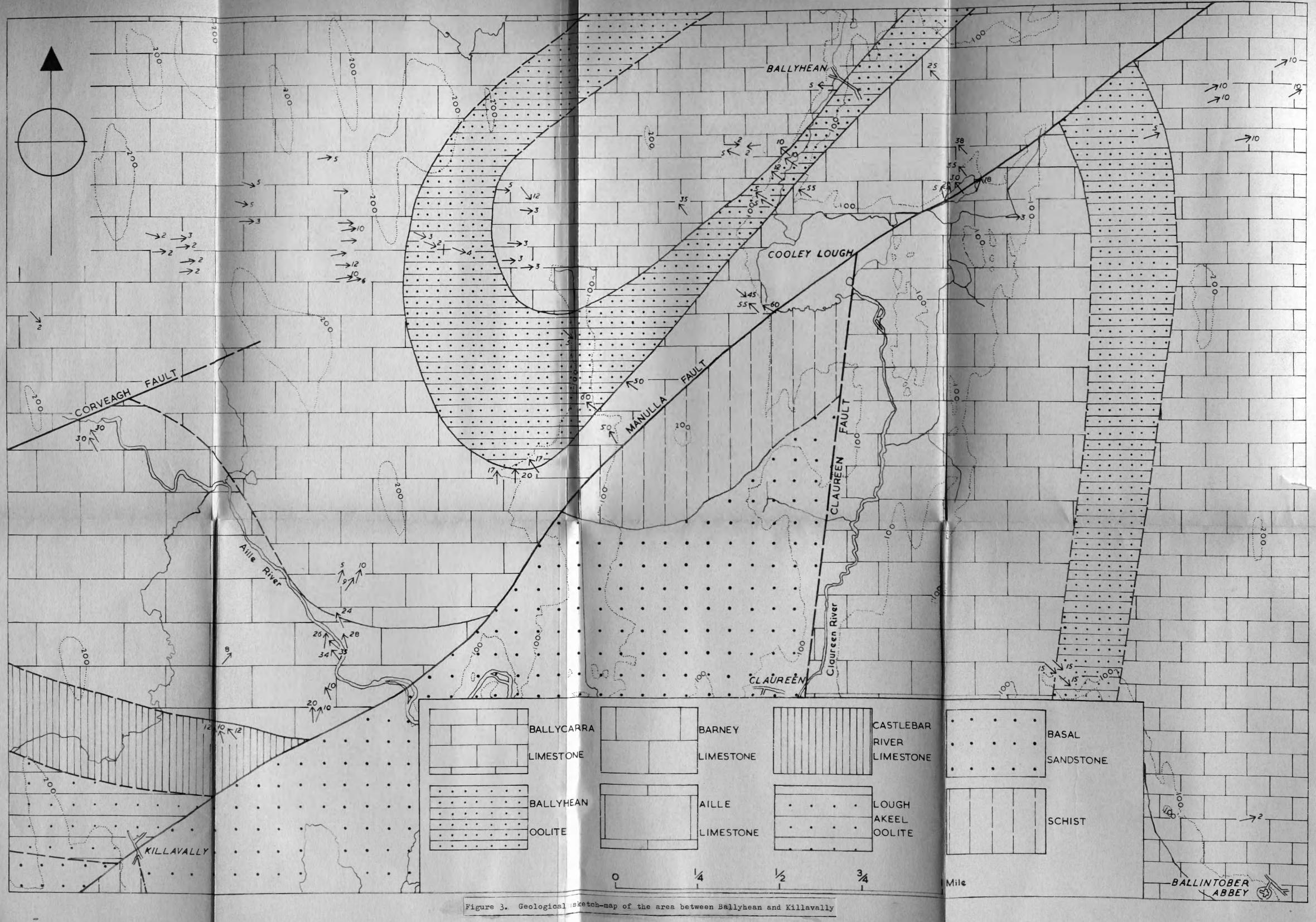
(27)

bands of black earthy and shaly limestone, but these decrease in frequency upwards, and the rock becomes purer, more coarsely crystalline and lighter in colour. Chert in the form of thin bands and small nodules is common. The rich fauna includes several species of fasciculate lithostrotiontids, <u>Aulophyllum</u>, linoproductids, spiriferids, <u>Orthoceras</u>, gastropods, and <u>Dentalium</u>.

The Aille Limestone is well exposed in the district around the village of Aille in the west of the area. A mile northwest of the village in the quarry at Mace, 20 feet of wellbedded, fine-grained, dark blue crinoidal limestones with thin shale partings are exposed. These are approximately 250 feet above the base of the group and contain a rich fauna of fasciculate lithostrotiontids, caniniids, large pustulids, linoproductids, orthotetids and spiriferids. At Aille Caves $\frac{3}{4}$ mile south-west of Aille, where the Aille River descends into a limestone cavern, 30 feet of well-bedded, massive fine-grained crinoidal limestones similar to those at the Mace quarry and at about the same level in the succession are exposed. The most common fossils are fasciculate lithostrotiontids, large zaphrentoids, linoproductids and large orthotetids.

Many exposures of limestones from 250 to 400 feet above the base of the group occur in the country south-east of Aille village. These are well-bedded, generally massive, crinoidal limestones with a rich fauna of corals and brachiopods - rocks similar in lithology and fauna to the limestones of equivalent horizons on the north crop of the group. At approximately 300 to 350 feet above the base of the group the limestones again contain a higher proportion of shaly and earthy beds than at higher or lower levels in the group. Exposures of limestones /of this

(28)



of this type are seen 300 yards south of Aille village, and 300 yards north of Hazelrock Lodge, $\frac{3}{4}$ mile south-east of Aille. Higher than this the limestones contain a progressively greater proportion of beds of coarse crinoidal debris and become lighter in colour.

A large number of exposures of limestones of this group are seen in the valley of the lower Aille River between & and 1 mile north-east of Killavally, where the thickness of the group is reduced to about 300 feet (Fig. 3, opposite). This thinning, together with the higher dips (up to 34°), have resulted in a marked narrowing of the outcrop of the group where it meets the fault. The limestones differ in no way lithologically from those of the group exposed elsewhere, being well-bedded, fine-grained. crinoidal limestones with shale partings and shaly beds - the latter being most prominent approximately 200 feet above the base The limestones have a rich fauna of corals and of the group. brachiopods, including one (undescribed) species of fasciculate lithostrotiontid which has not been found elsewhere in the group.

Examination of numerous thin sections of limestones of this group reveals a general similarity throughout. The limestones are ill-sorted and composed largely of crinoid and shell debris (the former predominating in all sections examined), together with the remains of foraminifera, bryozoa, ostracoda and other organic debris, set in a matrix of calcite. Occasionally the matrix is clear and crystalline, but usually it and the rest of the rock have suffered some recrystallization. Tiny rounded and corroded grains of non-calcareous sandy materials (usually quarts, less often alkaline and plagioclase felspars) are common throughout.

/Limestones

(29)

Limestones from Aille Caves contain a small percentage of coliths, possibly indicating that conditions during the deposition of limestones of this horizon were somewhat shallower in that region than elsewhere on the present outcrop. The coliths, which are undeformed, have suffered recrystallization, so that only traces of an original concentric structure remain. The cores of the coliths are completely recrystallized and no original nuclei were observed.

A common feature in thin sections of the coarser limestones of this group is the partial replacement of the calcite of the larger crinoid ossicles by aggregates of microcrystalline quartz.

Surface dolomitization of the limestones due to weathering is common, especially at the exposures south-west of Bohola and in the Aille and Killavally regions.

Chert is comparatively rare in the limestones of this group. It occurs in bands a few inches thick and in small nodules in the exposures at Boleyard 3 miles south-west of Bohola, in a band a few inches thick at Cushinsheeaun $1\frac{1}{3}$ miles north-west of Aille, and in the form of small nodules near Ballyvary. Between Castlebar and Turlough, (at Liscromwell and Monument Park), chert occurs in the form of small lenses and nodules, making up but a small percentage of the rock as a whole. The chert is usually pale-coloured and shows a tendency to weather to a sandy material.

As a whole this is the most richly fossiliferous group of the whole Carboniferous succession of the area. Fasciculate lithostrotiontids, caniniids, large zaphrentoid and carcinophyllid corals are characteristic, as are productid, pustulid, large orthotetid and spiriferid brachiopods. Apart from the crinoid debris the levels containing the greatest numbers of /recognisable

(30)

recognisable macrofossils are those immediately underlying the shales and shale partings between the beds of massive limestone, together with the horizons of comparatively coarse crinoidal material interbedded in the normal limestones of finer grainsize. Elasmobranch teeth were found in Gilmartin's quarry $l_{\rm S}^1$ miles south-west of Castlebar, where they occur in a single 2 foot bed of coarse crinoid debris which overlies 5 feet of finegrained dark blue crinoidal limestones.

Fauna.

Cf. Arachniophyllum simpler Smyth Aulophyllum sp. Caninia cylindrica Scouler Caninia of. cylindrica Scouler Caninia cf. benburbensis Lewis Caninia sp. Carcinophyllum simplex Garwood Carcinophyllum of. simplex Garwood Carcinophyllum sp. Clisiophyllum of. dublinense Smyth Diphyphyllum cf. fasciculatum (Fleming) (M'Coy) Diphyphyllum lateseptatum Diphyphyllum cf. lateseptatum (M'Coy) Koninckophyllum sp. Lithostrotion affine (Fleming) Lithostrotion cf. affine (Fleming) Howell Lithostrotion cf. caswellense Lithostrotion irregulare (Phillips) Lithostrotion cf. irregulare (Phillips) Lithostrotion martini Edwards and Haime

(31)

Lithostrotion cf. martini Edwards and Haime Lithostrotion phillipsi Edwards and Haime Lithostrotion proliferum Thomson and Nicholson Lithostrotion scoticum Hill Lithostrotion scotioum Hill (Diphymorphic type) Lithostrotion cf. scoticum H111 Lithostrotion cf. sociale (Phillips) Lithostrotion app. Michelinia cf. megastoma (Phillips) Michelinia sp. Palaeosmilia multilamellata M*Coy Palacosmilia sp. (Fischer) Syringopora distans Syringopora geniculata Phillips Syringopora ramulosa Goldfuss Syringopora reticulata Goldfuss Syringopora sp. Thysanophyllum pseudovermiculare (M'Coy) Amplexizaphrentis enniskilleni Edwards and Haime Amplexizaphrentis of. enniskilleni Edwards and Haime Hapsiphyllum cf. konincki Edwards and Haime Actinoconchus sp.

Lamellose athyrid Papillonaceous chonetids <u>Composita cf. ambigua</u> (J. de C. Sow) <u>Daviesiella cf. destinesi</u> (Vaughan) <u>Dictycolestus hindi</u> Nuir-Wood <u>Dictycolestus cf. multispiniferous</u> Nuir-Wood

Dictyoclostus semireticulatus (Martin) Dictyoclostus sp. Dielasma antiqua de Koninck Dielasma sp. Echinoconchus elegans (M*Coy) Echinoconchus punctatus (Martin) Echinoconchus cf. subelegans (Thomas) Echinoconchus cf. venustus (Thomas) Eomarginifera setosa (Phillips) Linoproductus cf. hemisphaericus (J. Sow) Linoproductus sp. Phricodothyris sp. Orthotetids Productus garwoodi Muir-Wood Productus of, productus (Martin) Pugnar pugnus (Martin) Pustula of. interrupta Thomas Pustula pyridiformis (de Koninck) Pustula pustulosa (Phillips) Pustula cf. pustulosa (Phillips) Rhipidomella michelini (L'Eveille) Spirifer of, ventricosus de Koninck Spirifer spp. Syringothyris sp. Striatiferoid productid Tylothyris laminosa (M'Coy)

Orthogeras sp.

Fenestella sp.

(33)

Aviculopecten sp.

Bellerophontid

Straparollus sp.

Dentalium sp.

Trilobite

Elasmobranch teeth

Sec. States

- Carto a la Presencia di Antonio da A

(f) BARNEY LIMESTONE

Distinction between this and the underlying group has been made partly on grounds of a difference in lithology, and partly on the basis of a marked alteration in the faunal assemblage which accompanies the less noticeable change in rock type. The prominent fossils of the Barney Limestone are several species of cerioid <u>Lithostrotion</u>, accompanied by species of <u>Linoproductus</u>. The base of the group has been drawn at the level at which cerioid lithostrotiontids first appear.

The Barney Limestone is approximately 300 feet thick. The limestones resemble those of the underlying group in that they are well-bedded, massive, crincidal limestones, They differ in that they are coarser, and usually of a paler blue or blue-grey. Except at the extreme base the group contains a very colour. much smaller proportion of interbedded shaly material than does the Aille Limestone, and at many exposures there is little trace of any shale partings between the beds of massive limestone. There is little lateral variation in the group, but in the uppermost 150 feet some beds contain a proportion of coliths. and in these beds the particles of crinoid and shell debris which make up the bulk of the rock often carry a thin "colithic These oolitic skin" of calcite on their external margins. horizons become increasingly prominent towards the top of the Limestones with a rich fauna of gastropods are common group. throughout.

Limestones near the base of the group are exposed at several localities south of Castlebar, at an exposure $\frac{11}{2}$ miles north-north-east of Manulla, and in the valley of the Aille River a mile north-east of Killavally.

/The quarry

(35)

The quarry at Curry 2 miles south of Castlebar shows 8 feet of well-bedded, massive, blue crinoidal limestones, within a few feet of the base of the group. Thin bands of coarse crinoid debris are frequent, and two beds of shaly material, each a few inches in thickness are interbedded with the massive limestones. Colonies of cericid lithostrotiontids are numerous and the fauna includes syringoporiids, linoproductids and gastropods. Similar limestones are exposed near Hawthorn Lodge 2 miles south-south-east of Castlebar, on the railway $2\frac{1}{2}$ miles south-east of Castlebar and at Middletown 14 miles north-north-east of Manulla. At each of these localities cericid and fasciculate lithostrotiontids. syringoporiids, large linoproductids, small pustulids, and gastropods were collected, and, in addition to these, Michelinia, Brachythyris, Composita, large orthotetids and spiriferids at the exposures 22 miles south-east of Castlebar.

Limestones of the lower half of the group are exposed at Barney and at several localities north and north-east of that village, north of the fault 2 miles north-east of Manulla, $1\frac{1}{2}$ miles east of Aille, and in the valley of the Aille River 1 mile north-east of Killavally.

At Barney 40 feet of well-bedded, massive, light blue-grey crinoidal limestones, devoid of shale partings, are exposed in the cliff on the north-western side of a small rounded hill a little south-east of the village, and on the south-east facing dip-slope behind the cliff. These limestones range from about 80 to 120 feet above the base of the group, and contain a rich fauna of cerioid lithostrotiontids and large linoproductids. The hill carries little drift or overburden and the limestones of the dip-slope are weathered into deep "grikes" on the joint planes.

/Limestones

Limestones slightly lower in the group are exposed in the stream south of Lough Nabo l_4^{\perp} miles north-east of Barney. These are massive blue orinoidal limestones with occasional thin shale partings. Cerioid lithostrotiontids in colonies up to 2 feet in diameter are the most common fossils, the fauna also including fasciculate lithostrotiontids, caniniids, clisiophyllids, large linoproductids, productids, and gastropods.

At Drunganagh 2 miles north-east of Manulla massive bluegrey crinoidal limestones about 100 feet above the base of the group are exposed. These are without shale partings and yielded a fauna of cerioid lithostrotiontids, syringoporiids, large linoproductids and gastropods.

A total of 10 feet of massive, blue crinoidal limestones are exposed $l\frac{1}{2}$ miles east of Aille. These limestones which are about 70 to 80 feet above the base of the group have a fauna of cerioid lithostrotiontids, large linoproductids and gastropods. In the quarry on the left bank of the Aille River 1 mile northeast of Killavally (Fig. 3, page 29) 30 feet of limestones a few feet above the base of the group are exposed. These are massive, richly fossiliferous blue crinoidal limestones with infrequent interbedded thin shales.

Thin sections of limestones from the lower half of the group reveal ill-sorted rocks composed largely of crinoid and shell fragments together with foraminifera, bryozoa and other organic debris, set in a matrix of calcite. Most sections contain a small amount of quartz and felspars, occurring as tiny rounded and corroded grains. Occasionally the calcite of the larger crinoid fragments is partially replaced by aggregates of microcrystalline silica. Onliths were observed in thin sections from one locality only - the more easterly of the two exposures /limites

(37)

1¹/₂ miles east of Aille. The coliths, which make up only a minor percentage of the limestone, average about 0.3 mm. in diameter. They have suffered partial recrystallization but traces of a structure of concentric shells remain discernable. Films of "algal dust" on the exterior of the calcite shells are frequent. A foraminiferal test has served as a nucleus in some coliths, but often no nucleus is perceptible.

Limestones of the upper half of the group are exposed in a small area between $1\frac{1}{2}$ and 2 miles west of Ballyhean; and over a relatively narrow NE.-SW. belt some $3\frac{1}{2}$ miles in length, south of Ballyhean.

About 2 miles west-south-west of Ballyhean massive blue crinoidal limestones without shale partings are revealed at several exposures of strata ranging from 160 to 180 feet above the base of the group. The fauna consists of gastropods and fragmentary brachiopods (principally pustulids and spiriferids). About 13 miles west-south-west of Ballyhean 5 to 6 feet of limestones approximately 200 feet above the base of the group are These are massive, blue-grey, secondarily dolomitized exposed. crinoidal limestones with thin bands of coarse crinoid and shell debris, and a sparse fauna of fragmented spiriferids. A few feet of limestones about 270 feet above the base of the group. are exposed 12 miles west-south-west of Ballyhean, these too are They are coarse, pale blue-grey, secondarily dolomitized. massive limestones composed of well rounded crinoid debris and shell fragments - both often carrying thin "colithic skins" of calcite, set in a calcite matrix. There are no shale partings and the identifiable macrofossils other than the crinoid and shell fragments are absent.

The exposures from l_2^1 to 2 miles east-north-east of Bally-/hean

(38)

hean are of richly fossiliferous limestones from about 200 to 240 feet above the base of the group. Thin bands of limestones with coliths are frequent. At Buncam East $l\frac{1}{2}$ miles north-east of Ballyhean 3 beds, each about a foot in thickness of heavilyweathered, coarse brown dolomite occur. These are about 200 feet above the base of the group. The two exposures of horizontally-lying strata 3 miles north-east of Ballyhean are of massive blue-grey crinoidal limestones about 200 feet above the base of the group. Cerioid and fasciculate lithostrotiontids, caniniids, linoproductids, pustulids and gastropods occur in these limestones.

Massive blue-grey crinoidal limestones all in the uppermost 50 feet of the group are exposed along a narrow belt of country stretching from $l_4^{\frac{1}{4}}$ miles south-west of Ballyhean to $l_4^{\frac{1}{4}}$ miles east-north-east of Ballyhean. Oolitic beds, and bands of coarse crinoid debris are frequent throughout. The rich fauna includes cerioid and fasciculate lithostrotiontids, caniniids, clisiophyllids linoproductids and gastropods. <u>Composita ficoides</u> (Vaughan) associated with a species of <u>Linoproductus</u> resembling Vaughan's <u>Linoproductus \mathscr{G} occurs in limestones a few feet below the top of</u> the group at Buncam West, $l_2^{\frac{1}{2}}$ miles north-east of Ballyhean. Massive blue-grey limestones with a rich fauna of gastropods are exposed south of the fault $\frac{3}{4}$ mile south-east of Ballyhean.

The uppermost 30 feet of the group are well exposed in the quarry $1\frac{1}{2}$ miles south-west of Ballyhean (Fig. 3, page 29), where they are seen underlying 8 to 10 feet of the Ballyhean Golite. These uppermost beds of the Barney Limestone are massive, wellbedded, blue-grey crinoidal limestones without shale partings. Thin sections reveal that the particles of organic detritus crinoid debris, shell fragments, bryozoa and foraminifera - often //carry

(39)

carry thin "oolithic skins" of calcite. Beds up to several feet in thickness of coarse crinoid and shell debris occur. A 3 foot bed composed of coarse crinoid debris and tiny brachiopods, about 15 feet from the top of the group, exhibits graded-bedding structures. The limestones have a rich fauna of cerioid and fasciculate lithostrotiontids, clisiophyllids, large linoproductids and spiriferids.

Thin sections of limestones from the upper half of the group show every gradation to be present from ill-sorted, often coarse. fragmental limestones (composed of crinoid and shell fragments and other organic debris) completely lacking colithic developments: and limestones composed of coliths, and organic debris all of which carries "oolithic skins" of calcite. Tiny rounded and corroded grains of quartz and felspars are frequent throughout. Recrystallization was observed in many specimens. The matrix of the rock is usually clear crystalline calcite. The ooliths. where present, normally range between 0.4 mm. and 0.6 mm. in size. and exhibit a structure of concentric shells, each shell being composed of radially disposed needles of calcite. The nucleus is usually a calcite fragment, a foraminiferal test, or more rarely a tiny grain of quartz. Concentric films of "algal dust" are a common feature of both coliths and the "colithic skins" of the organic detritus.

The fasciculate lithostrotiontids in this group are fewer in kinds and numbers than in the Aille Limestone, as are the other corals and brachiopods (except cerioid lithostrotiontids and linoproductids).

/Fauna

(40)

Fauna.

Caninia cf. cylindrica Scouler Caninia sp. Carcinophyllum of, kirsopianum Thomson Caroinophyllum simplex Garwood Carcinophyllum sp. Clisiophyllum sp. Diphyphyllum fasciculatum (Fleming) Diphyphyllum cf. lateseptatum (M'Coy) Lithostrotion aranea (M'Coy) Lithostrotion of. irregulare (Phillips) Lithostrotion of. martini Edwards and Haime Lithostrotion portlocki (Bronn) Lithostrotion cf. portlocki (Bronn) Lithostrotion m'coyanum Edwards and Haime Lithostrotion scoticum Hill Lithostrotion of. sociale (Phillips) Lithostrotion sp. (cerioid) Michelinia tenuisepta (Phillips) Palaeosmilia multilamellata M'Coy Syringopora cf. geniculata Phillips Syringopora ramulosa Goldfuss Syringopora reticulata Goldfuss Syringopora cf. reticulata Goldfuss Syringopora sp.

Athyris sp.

Brachythyris sp.

Cleiothyridina cf. royssii (L'Eveille) <u>Composita cf. ambigua</u> (J. de C. Sow) <u>Composita ficoides</u> (Vaughan)

(41)

Composita sp.

Dictyoclostus sp.

Echinoconchus elegans (M'Coy)

Echinoconchus punctatus (Martin)

Linoproductus cf. Ø Vaughan

Linoproductus "corrugato-hemisphaericus" cf. mut. 82 Vaughan

and the second second states and the second s

Linoproductus cf. rhenanus Paeckelmann

Linoproductus sp.

Orthotetid

Papillionaceous chonetids

Pustula pyxidiformis (de Koninck)

Spirifer spp.

Thomasia sp.

Bellerophontids

Euomphalus sp. Naticopsis sp.

Loxonema sp.

Straparollus sp.

Bryozoa

Trilobite

(g) **BALLYHEAN** OOLITE

Following on the Barney Limestone, and to some extent foreshadowed by the colitic developments in the upper beds of the latter, lies this 80 feet of colite, occurring in three cutcrops - one to the north and the others south of the Manulla fault in the south-west of the area. The colite is a well-bedded and well-jointed, massive limestone, devoid of shale partings, and shows little or no lateral or vertical variation other than a slight vertical variation in the size of the coliths. It is a dull blue colour when freshly broken, and light grey where subjected to weathering. The outcrop of the group is usually marked by a low ridge, except where this is obscured by deep drift or cut by streams.

The base of the group is exposed in the quarry l_{Ξ}^{\perp} miles south-west of Ballyhean (Fig. 3, p. 29), where 30 feet of the uppermost beds of the Barney Limestone are exposed, overlain by about 10 feet of oolite. One group grades into the other without a sharp junction. The uppermost beds of the Barney Limestone contain a proportion of coliths, and the particles of organic debris often carry "colithic skins" of calcite. The base of the group is also exposed 1 mile south-west of Ballyhean, (where 4 feet of colite is underlain by 4 to 5 feet of crincidal limestone containing coliths); and at the quarry 2 miles southsouth-east of Ballyhean (where the lowermost few feet of about 20 feet exposed are crincidal limestones, these being overlain by 14 to 15 feet of colite.

About 1 miles west-south-west of Ballyhean 40 feet of colite are exposed ranging from approximately 10 feet to 50 feet above the base of the group. At Kinturk Castle 3 mile north-/west

(43)

east of Ballyhean about 40 feet of colite also ranging from about 10 to 50 feet above the base of the group are exposed. Slightly higher beds are exposed $1\frac{1}{4}$ miles south-west of Ballyhean and 1 mile east-south-east of Ballyhean (where the colite has suffered slight secondary dolomitization).

The uppermost 10 to 20 feet of the group, and the upward passage into the crinoidal limestones of the Ballycarra Limestone, is seen at the exposures on the steep scarp $\frac{1}{4}$ to $\frac{1}{2}$ a mile southwest of Ballyhean, (Fig. 3, p. 29). The passage from colite to crinoidal limestone is a gradual one, and there are developments of colitic bands up to a foot in thickness in the lowermost few feet of the Ballycarra Limestone.

Thin sections show the colite to consist of ellipsoidal and spheroidal coliths in a calcite matrix. The coliths average 0.3 mm. to 0.4 mm. in size in rocks from near the base of the group, and there is a gradual upwards increase in average size to about 50 feet from the base where the average is 0.7 mm. to 0.8 mm.. followed by a slight upward decrease, until, in the uppermost beds, the coliths average approximately 0.5 mm. in The coliths are composed of concentric shells of diameter. calcite, each shell exhibiting a structure of radially disposed needles of calcite. Many shells carry an outer film of "algal dust", and in some coliths this "algal dust" extends into the shells in radially disposed wedge-shaped dusky patches tapering inwards and continuous with the outer film. Many ooliths have no recognisable nucleus, others have nuclei of small fragments of calcite - a fragment of brachiopod shell, crinoid ossicle, bryozoan, or commonly a complete foraminiferal test. In a few coliths a quartz grain, rounded and corroded, has served as a nucleus for deposition. The matrix of the rock consists of /clear.

clear, finely-crystalline calcite which often contains rounded and corroded of detrital quartz, and occasionally fresh angular felspars, neither showing colithic filming.

As might be expected in rocks of this type, recognisable macrofossils are very rare. Only two specimens were found, both at the large exposure of colite $1\frac{1}{4}$ miles west-south-west of Ballyhean, (1 mile due west of Cooley Lough).

Fauna. Lithostrotion cf. irregulare Phillips Syringopora geniculata Phillips

and the second second

en es el el el el especial de la compactica de la facta de la compactica de la compactica de la compactica de l

a series a company of the second s

and standard in the standard and the standard

and the state of the second state of the second state of the

(h) **BALLYCARRA LIMESTONE**

At the top of the Ballyhean Colite there is a reversion of rock type to orinoidal limestones, often closely resembling in lithological type, and in faunal facies, the crinoidal limestones lower in the succession. The main outcrop of these limestones forms a great spread in the southern and eastern parts of the area, and a small outlier of the lower beds, just over one square mile in extent, occupies the core of the syncline whose axis runs north-east - south-west through Ballyhean.

The Ballycarra Limestone is about 550 feet thick. The most frequent rock type is a fine-grained, well-bedded, massive, blue or dark blue crinoidal limestone, with shale partings. Very fine-grained black "mud-pellet" limestones are developed about 50 to 80 feet above the base of the group, and beds of coarse crinoid debris are common in the upper 450 feet of the group. There appears to be little lateral variation.

The upward passage from the Ballyhean Oolite into the crincidal limestones is a gradual one. The ill-sorted, finegrained crincidal limestones of the lowermost 15 to 25 feet of the group contain a small proportion of coliths, and occasional bands of colite a few inches in thickness are developed. Numerous exposures of these beds occur at the western end of the outlier, about 1 mile west-south-west of Ballyhean (Fig. 3, p. 29). The coliths average 0.3 mm. to 0.4 mm. in diameter, and have a structure of concentric shells, each shell being made up of radially-disposed calcite needles. Many coliths have no perceptible nucleus, but where a nucleus is observable, it consists of a fragment of calcite, a foraminiferal test, or a corroded grain of quartz. Rounded and corroded grains of quartz are present in /the matrix

(46)

the matrix of the rock also.

About 40 to 50 feet of the lowermost beds of the group are preserved on the outlier, and it is only on the outlier, (at Derrew, 600 yards south-west of Ballyhean), that beds at the extreme base of the group are exposed. They are well-bedded, massive, fine-grained, blue crinoidal limestones containing a small proportion of coliths. The rich fauna of corals and brachiopods includes <u>Composita ficoides</u> (Vaughan), and <u>Davidsonina carbonaria</u> (M°Coy). The latter was collected from a single 3 foot bed of fine-grained crinoidal limestone about 15 feet above the base of the group.

Between 50 and 80 feet above the base of the group about 30 feet of very fine-grained, well-bedded, black limestones with intervening calcareous shales are developed. The best exposure in these limestones is the quarry at Liscunnell $1\frac{1}{4}$ miles eastsouth-east of Ballyhean, where about 20 feet of well-bedded. fine-grained, secondarily dolomitized, black limestones are seen. The limestones are in beds from a foot to 3 feet in thickness. with interbedded black calcareous shales from an inch to 6 inches No macrofossils were found in limestones or shales. in thickness. About 6 feet of similar strata are exposed 🛓 mile north of Ballintober Abbey where the limestones contain a sparse fauna of belle-Thin sections of limestones from Liscunnell and rophontids. Ballintober reveal very fine-grained limestones containing small dark ovoid "mud-pellets", occasional recrystallized micro-coliths. finely-comminuted organic debris, and the remains of numerous ostracods: together with rare, tiny, rounded and corroded grains of quartz; in a matrix of cloudy, cryptocrystalline calcite.

At Liscunnell the very fine-grained dark limestones are overlain by about 20 feet of secondarily-dolomitized, fine-grained, /ill-sorted.

(47)

ill-sorted, blue-grey crinoidal limestones with a brachiopod fauna including athyrids, productids, and spiriferids. At Ballintober the dark very fine-grained black limestones are overlain by fine-grained blue crinoidal limestones containing <u>Michelinia</u>, productids and pustulids.

Limestones from about 100 to 300 feet above the base of the group are well exposed in that part of the area north and east of Ballintober Abbey and south and west of Ballycarra. The rocks are well-bedded, massive, crinoidal limestones with thin Developments of coarse crinoid debris up to 10 shale partings. feet or so in thickness are common, and good exposures of these coarse beds are seen at Knockaraha $\frac{3}{4}$ mile north-north-east of Ballintober, at Newtown $1\frac{3}{4}$ miles north-east of Ballintober, at Ringarrun 14 miles east of Ballyhean, and at Cloonconragh 24 miles east of Ballyhean. Both the finer-grained limestones and the coarser beds of crinoidal debris have a rich fauna of corals and brachiopods. Limestones from about 250 to 300 feet above the base of the group are especially rich in fossils. Good exposures of these limestones occur at several localities about 2 miles east of Ballyhean. A total of about 16 feet of crinoidal limestones are exposed. The fauna includes caniniids, fasciculate lithostrotiontids (in colonies up to 3 feet across), Palaeosmilia, large zaphrentoids, athyrids, Camarotoechia, chonetids, productids, pustulids, Spiriferina, Tylothyris, and gastropods.

The deepened bed of the Manulla River at Ballycarra affords a section through about 30 feet of well-bedded, massive, finegrained, blue crinoidal limestones with thin shale partings and occasional bands of coarse crinoidal debris up to a foot in thickness. The lowest rocks exposed in this section are about /300 feet

(48)

300 feet above the base of the group. The limestones contain a rich fauna of caniniids, fasciculate lithostrotiontids, <u>Syringopora</u>, large zaphrentoids, small chonetids, linoproductids, large orthotetids, <u>Tylethyris</u>, and gastropods. Fine-grained, secondarily-dolomitized, crinoidal limestones containing a similar fauna are exposed 1 mile north-west of Ballycarra.

Limestones between 350 and 450 feet above the base of the group are exposed in the Manulla district, south of Ballycarra, east of Balla, and near Mayo.

In the quarry at Manulla village 12 feet of massive blue crinoidal limestones with shale partings are exposed. The lower 4 feet consists of coarse, current-bedded, crinoidal limestones with thin shale partings which follow the current bedding. The upper 8 feet are well-bedded, fine-grained crinoidal limestones with black chert in nodules up to a foot long. The rich fauna includes <u>Dibunophyllum</u>, <u>Lithostrotion junceum</u>, <u>Lithostrotion</u> <u>pauciradiale</u>, <u>Palaeosmilia</u>, <u>Syringopora</u>, small zaphrentoids, gigantellid productids, and gastropods.

The more southerly of the two exposures l_2^+ miles south of Manulla is of 6 feet of coarsely crystalline current-bedded orinoidal limestone with a sparse fauna including <u>Palaeosmilia</u>, <u>Syringopora</u>, small zaphrentoids, and <u>Daviesiella carinata</u>. The more northerly exposure is of beds a few feet higher. Five feet of well-bedded dark blue crinoidal limestones with thin shale partings and rare nodules of black chert are exposed. The fauna includes caniniids, <u>Dibunophyllum</u>, <u>Michelinia</u>, zaphrentoids, chonetids, gigantellid productids, linoproductids, pustulids, <u>Orthoceras</u>, <u>Conocardium</u>, gastropods, and bryozoa.

South of the Manulla fault 2 miles south-west of Manulla, (where the regional dip has been reversed by movements on the /fault

(49)

fault plane), about 8 feet of blue crinoidal limestones with thin shale partings are exposed in a small crag feature rising from the surrounding peat-bog. The fauna includes <u>Dibunophyllum</u> fasciculate lithostrotiontids, <u>Syringopora</u>, and small linoproductids.

Six feet of well-bedded, coarse, crinoidal limestones exposed 2 miles south of Ballycarra, have a fauna of fasciculate lithostrotiontids, <u>Michelinia</u>, <u>Daviesiella</u>, orthotetids, productids and pustulids. Half a mile south-west of Mayo 8 feet of fine-grained, well-bedded, blue crinoidal limestones are exposed near the bridge over the Manulla River. These yielded a fauna including caniniids, <u>Dibunophyllum</u>, fasciculate lithostrotiontids, <u>Daviesiella carinata</u>, linoproductids, productids, and pustulids.

Towards 450 feet above the base of the group the limestones gradually become paler in colour and the shale partings become less frequent. Simultaneously with this change in lithology cerioid lithostrotiontids appear in the fauna. Limestones of this type are exposed north of New Dublin 3 mile north-west of Ballycarra, and at the more easterly of the exposures 2 miles east-The fauna in addition to cerioid lithostronorth-east of Balla. tiontids includes Dibunophyllum, fasciculate lithostrotiontids, linoproductids, productids and bellerophontids. These limestones pass upwards into purer, blue-grey, massive well-bedded crinoidal limestones devoid of shale partings. The limestones which probably total no more than 20 feet in thickness are well exposed north of New Dublin 1 mile north-west of Ballycarra, at the more westerly of the exposures 2 miles east-north-east of Balla, and at several small exposures in the streams $1\frac{1}{4}$ miles south-west of Bohola (south of the Manulla Fault). The prominent fossils are abundant colonies of cerioid lithostrotiontids accompanied by /linoproductids

linoproductids and productids. The cerioid lithostrotiontids all belong to a single species <u>Lithostrotion portlocki</u> (Bronn).

The pale limestones pass upwards into well-bedded, finegrained, dark-blue crinoidal limestones, with shale partings and beds up to several feet in thickness of coarse crinoidal debris. These uppermost limestones of the group are exposed south-west of Bohola, south-south-east of Manulla (at the south-western tip of the outcrop of the Upper Series), south-east of Ballycarra and south of Balla.

About 14 miles south-west of Bohola several small exposures, each of a few feet of dark fine-grained crinoidal limestones, occur in the northward-flowing streams. The fauna consists of small caniniids, fasciculate lithostrotiontids, and linoproductids.

About 12 miles south-south-east of Manulla, a total of 20 feet of well-bedded dark blue crinoidal limestones are exposed, with a 3 feet bed of coarse crinoidal debris 4 feet from the top of the section. The lower 8 feet exposed are iron-stained and contain cubes of pyrite. The fauna includes <u>Syringopora</u>, gaphrentoids, <u>Actinoconchus expansa</u>, productids and pustulids. Many of the brachiopods are beekitised.

In the bank of the Manulla River 2 miles south-east of Ballycarra 5 feet of secondarily-dolomitized, fine-grained wellbedded crinoidal limestones are exposed. The fauna includes small zaphrentoids, and fragmentary brachiopods.

A mile south of Balla 9 feet of well-bedded, fine-grained, dark crinoidal limestones are exposed in the quarry at Ardboley, with a 4 inch band of shale 5 feet above the base of the section. No identifiable macrofossils were found in these limestones which are very near the top of the group.

Thin sections of limestones higher than 100 feet above the /base

(51)

base of the group show in every case an ill-sorted rock composed of crinoid and brachiopod fragments and other organic debris including bryozoa and foraminifera, together with a small percentage of rounded and corroded grains of quartz, in a matrix of calcite. The matrix is usually cloudy and recrystallized but occasionally clear and crystalline.

The fauna of the Ballycarra Limestone as a whole is relatively rich. Fasciculate lithostrotiontids, caniniids, large productoids, pustulids, and chonetids are characteristic. <u>Carcino-</u> <u>phyllum simpler</u>, <u>Chaetetes septosus</u>, <u>Composita ficoides</u>, and <u>Davidsonina carbonaria</u> were found only in the lowermost 40 feet of the group.

Fauna.

Caninia benburbensis Lewis Caninia cf. cylindrica Scouler Caninia subibicina M'Coy Caninia sp. Carcinophyllum simplex Garwood Carcinophyllum cf. kirsopianum Thomson Carcinophyllum sp. Chaetetes septosus Fleming Diphyphylloid clisiophyllid Dibunophyllum bipartitum bipartitum (M'Coy) Diphyphyllum cf. fasciculatum (Fleming) Diphyphyllum spp. Koninckophyllum sp. (Fleming) Lithostrotion cf. affine Lithostrotion irregulare (Phillips)

(52)

Lithostrotion junceum (Fleming) Lithostrotion martini Edwards and Haime Lithostrotion cf. martini Edwards and Haime Lithostrotion pauciradiale M*Coy Lithostrotion cf. pauciradiale M'Coy Lithestrotion phillipsi Edwards and Maime Lithostrotion cf. phillipsi Edwards and Haime Lithostrotion portlocki (Bronn) Lithostrotion cf. proliferum Thomson and Nicholson Lithostrotion cf. scotigum Hill Lithostrotion sp. Michelinia cf. favosa Goldfuss Michelinia cf. megastoma (Phillips) Palaeosmilia multilamellata M*Coy Syringopora geniculata Phillips Syringopora cf. geniculata Phillips Syringopora ramulosa Goldfuss Syringopora cf. reticulata Goldfuss Zaphrentoids (small) Amplexizaphrentis cf. enniskilleni Edwards and Haime Amplexizaphrentis sp.

Actinoconchus expansa

Athyris spp.

Camarotoechia sp.

Chonetes of. papillonaceus Phillips

Chonetes laguessianus de Koninck

Composita ficoides (Vaughan)

Davidsonina carbonaria (M'Coy)

Daviesiella carinata (Garwood)

Daviesiella cf. destinezi (Vaughan) Dictyoclostus sp. Echinoconchus punctata (Martin) Gigantellid productid Krotovia cf. spinulosa (Martin) Linoproductus aff. corrugatus (M'Coy) Linoproductus cf. hemisphaericus (J. Sow) Linoproductus cf. rhenanus Paeckelmann Linoproductus sp. Orthotetid (large) (Phillips) Pustula pustulosa (de Koninck) Pustula pyxidiformis Spirifer sp. Spiriferina sp. Stenocisma kingii (Davidson) Tylothyris laminosa M'Coy 建结合合金 化氨基酸乙二乙二氨基 Orthoceras sp. أنبرك بالمراجع فتجر متهجي فتناده (J. Sow) Conocardium hibernicum a is the a latter water of a latter Bellerophontids Straparollus sp. e a la serie de la serie d Bryosoa and the set of a factor of the state of the set Trilobite Ostracoda

alah dari kerang

 $\frac{1}{2} \sum_{i=1}^{n} |z_i|^2$

1 **3** 0-

1. 1. 1. 1. 1. 1. 1.

(54)

(1) BALLA LIMESTONE

The Balla Limestone, which is about 200 feet thick eutcrops in four areas:

1. About $1\frac{1}{4}$ miles north-east of Manulla, overlying the reef limestones.

2. A narrow belt of country between Manulla and Ballinamore, south of, and bordering, the outcrop of the sandstones and shales of the Upper Series.

3. Around Ballintleva in the southern part of the area. 4. The region of Magheraboy and Ballyhowley House, l_{B}^{1} miles south-west of Knock, in the south-eastern part of the area. Except in the region north-east of Manulla where reef limestones are developed in the group, the country underlain by the Balla Limestone is flat and low-lying. The outcrop of the rocks of the Upper Series, except on the northern side where the boundary is a faulted one, is ringed by a strip of low ground, forming a marked contrast to the steep hillsides produced by erosion of the overlying shales, mudstones and sandstones.

Considerable lateral and vertical variation is exhibited by the group. Four types of limestone are present: 1. Very fine-grained black calcite-mudstones, sub-porcellaneous in texture, containing numerous ostracod fragments, and more rarely finely comminuted crinoidal and shell debris. 2. Fine-grained, black limestones composed of "mud-pellets", ostracod remains, and nodular colonies of stromatoporid and codiacean algae, in a matrix of finely-crystalline calcite. The "mud-pellets" are small ovoid and elongate ovoid bodies of very fine-grained, dark, calcareous mud.

3. Fine-grained dark-blue crinoidal limestones, composed of /finely

(55)

finely comminuted ill-sorted crinoid and shell debris, foraminifera and other organic detritus, together with rare, tiny, rounded and corroded grains of quartz, in a matrix of finelycrystalline calcite. Films of muddy material, parallel to the bedding, are frequent in thin-sections of this type of limestone. 4. Fine-grained colites, usually dark blue in colour, but coccasionally dove-grey (as at the quarry at Rockstown $\frac{1}{2}$ mile north-east of Balla).

At all exposures the limestone is well-bedded, and usually The limestone beds range from 6 inches to 4 feet in very dark. thickness, and, except where an exposure is made up wholly of colite, the limestones are separated by black calcareous shales. sometimes as mere partings, but often as bands of 5 or 6 inches Usually each bed is made up wholly of one type in thickness. of limestone - inveriably so if the limestone is of the finegrained crinoidal type. Occasionally calcite-mudstones. "mudpellet" limestones with algae, and colite, occur in the same bed in bands from a fraction of an inch to several inches in thickness. An example of this occurs in the uppermost bed of the quarry at Carrowntobereighter 14 miles south-east of Manulla. Eight feet of fine-grained limestones are exposed, in beds from 8 inches to 33 feet thick with interbedded shales up to 34 inches thick. Productus redesdalensis Muir-Wood occurs in great numbers in a band 5 inches thick 21 feet above the base of the exposed strata. The lower 6 feet of limestones exposed are very fine-grained calcite-mudstones with lenses of "mud-pellets". The uppermost bed, some 14 inches in thickness, is made up as follows:

3.	Fine-grained, dark blue colite	6
2.	Current-bedded "mud-pellet" limestone with	
	numerous ostracods/1.	1] Very

ins.

(56)

The colite is composed of spheroidal and ellipsoidal coliths averaging 0.3 mm. to 0.4 mm. in diameter, together with estracod fragments showing colithic filming, in a matrix of finely-crystalline calcite. The coliths have a concentric structure of shells of calcite, each shell made up of radially disposed calcite needles. The exterior of most shells carries a film of "algal dust" which extends into the shell in wedge-shaped, radially disposed patches, tapering inwards and continuous with the film on the exterior. The cores of the coliths are often recrystallized and occupied by a single crystal of calcite, but a small proportion have a visible nucleus consisting of a fragment of catracod test.

Other exposures show the different types of limestone in alternating succession, with intervening shale bands. At the more easterly of the two exposures at Ballintleva the following section is exposed:

		13.	ins.
7.	Secondarily-dolomitized, black, sub-porcellaneous		
	calcite-mudstone with ostracod fragments	2	0
6.	Black calcite-mudstones alternating with black		
	shales, each in beds to $l\frac{1}{2}$ inches thick (heavily		
	weathered)	1	0
5.	Fine-grained, dark blue crinoidal limestones		
	(showing films of mud in thin-section parallel to		
	the bedding). Brachiopod fragments in lower		
	half	3	0
		4. BI	lack

ins.

(57)

4	Black calcareous shale	ft.	ins.
4.	Black calcareous shale		6
3.	Fine-grained black limestone composed of "mud-	that as	
	pellets", ostracod fragments, and colonies of		•
	calcareous algae up to 1 cm. in diameter	1	6
2.	Black calcareous shale		5
1.	Black sub-porcellaneous calcite-mudstone with		
	ostracod fragments	1	0

The limestones of the 5 feet of strats exposed west of Ballintleva are all black calcite-mudstones with rare ostracod remains.

The exposures due north of Balla are each of a few feet of fine-grained, dark-blue colitic limestones devoid of shale par-At the exposure 3 mile north of Balla lenses and bands of tings. mottled and banded cherts up to 6 inches in thickness occur. Petrographically the colites are similar to the colite at Carrowntobereighter. At Rockstown & mile north-east of Balla about 25 feet of fine-grained blue-grey colite is exposed. The spheroidal ooliths average 0.2 mm. to 0.3 mm. in size. In common with the rest of the rock they have suffered recrystallization, but it is possible to discern an original concentric structure of shells of calcite around a calcite fragment, quartz-grain or foraminiferal test nucleus. The coliths, together with foraminifera and ostracod fragments (both carrying colithic films of calcite), and tiny rounded and corroded grains of quartz, are set in a matrix of finely-crystalline calcite. Pyrite orystals up to several millimetres in size are common.

The exposure l_{\pm}^3 miles east-north-east of Balla, north of the western end of the Ballinamore fault, is of 6 feet of fine-grained dark limestones with rare crinoid ossicles and numerous colonies /of Lithostrotion

(58)

of <u>Lithostrotion junceum</u>. In thin section the rock is revealed as recrystallized to a fine-grained mosaic of calcite in which the organic remains - corals, crinoid fragments, brachiopod spines and ostracod fragments - though also recrystallized, have retained their identity. At Ballinamore House about 2 feet of black sub-porcellaneous calcite-mudstone with a sparse fauna of productids is exposed in the bed of the Pollagh River.

At Magheraboy $1\frac{3}{4}$ miles south-west of Knock 10 feet of flatlying limestones with interbedded shales are exposed. Apart from an 18 inch bed of black "mud-pellet" limestones with fragmentary gastropods 6 feet from the base of the exposed strata, all the limestones are the dark blue fine-grained crinoidal type. The fine-grained crinoidal limestones exposed at the small quarry $\frac{1}{4}$ mile north-west of Magheraboy contain nodules of black chert up to a few inches in length. North of Ballyhowley House, $1\frac{1}{4}$ miles south-west of Knock, 10 feet of fine-grained, very dark, crinoidal limestones are exposed, with a sparse fauna of athyrids and productids.

On the eastern side of the reef limestone l_2^2 miles northeast of Manulla (Fig. 4, p. 62) there are a number of exposures each of a few feet of the approximately 60 feet of bedded limestones of this group overlying the reef. These are well-bedded calcite mudstones - dark-grey and lacking shale partings in the lowest beds, but becoming black in the higher beds which have interbedded shaly bands.

The exposures $\frac{1}{2}$ mile south of Bohoge are of dark-grey bedded calcite mudstones 10 to 15 feet above the reef limestones. They are devoid of shale partings and bands of black chert a few inches thick are frequent. The limestones contain rare specimens of <u>Dibunophyllum</u>, athyrids and spiriferids. Beds 25 to 50 feet /above above the reef are exposed 50 to 150 yards south-west of Bohoge. These are black calcite mudstones in beds up to a foot or two in thickness with thin shale partings. The limestones have a sparse fauna of productids and the shales contain rare lamellibranchs. A small exposure 100 yards north of Bohoge shows about 5 feet of well-bedded dark-grey and black calcite mudstones with thin shale partings and rare nodules of blue chert. Several thin bands of crinoid debris occur. The most prominent fossils are partially silicified spiriferids.

No macrofossils were seen in colites of this group. In addition to the specimens in the quarry at Carrowntobereighter fragments of <u>Productus redesdalensis</u> were obtained from the exposures near Ballintleva. Small zaphrentoids, <u>Michelinia</u> and <u>Syringopora</u> occur in the 3 feet of black, calcite-mudstones exposed $\frac{1}{4}$ mile east of the Carrowntobereighter quarry.

Fauna.

Dibunophyllum bipartitum bipartitum (M°Coy) Lithostrotion junceum (Fleming) Michelinia favosa (Goldfuss) Syringopora reticulata Goldfuss Zaphrentoids (small)

Athyris sp. <u>Productus redesdalensis</u> Muir-Wood <u>Productus</u> sp. (small) <u>Spirifer sp.</u>

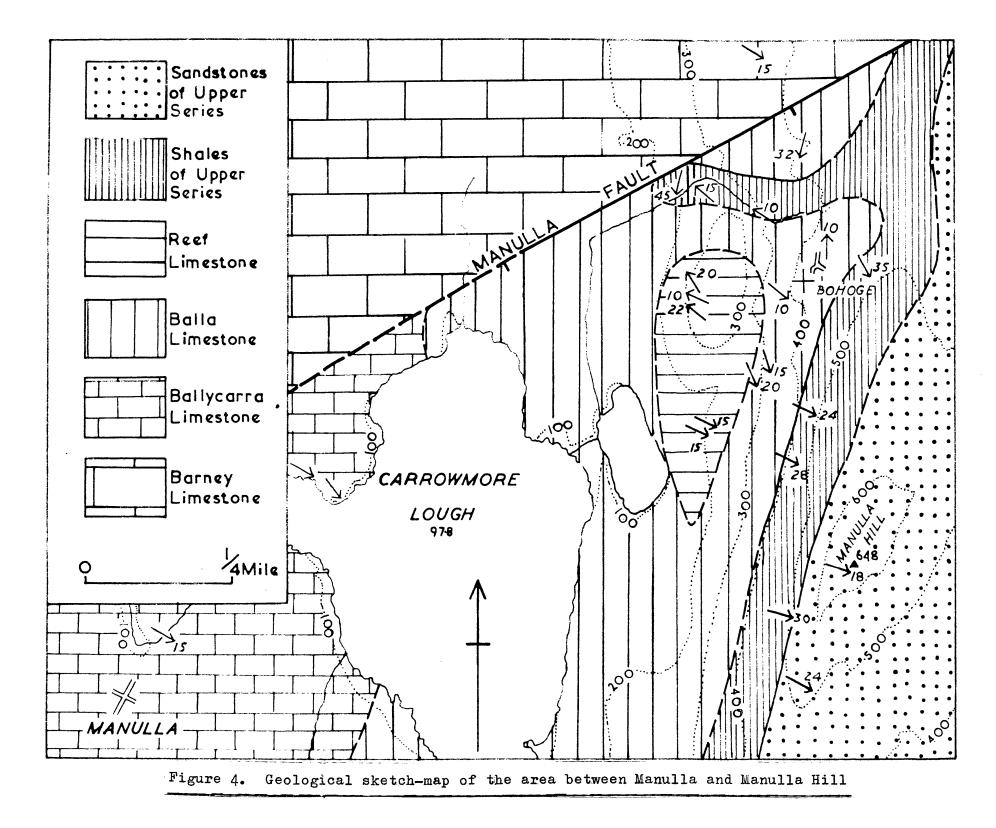
Ostracods

(60)

Fragmentary gastropods

٠

Lamellibranchs, possibly <u>Myalina</u> sp.



(j) REEF LIMESTONE

Reef limestones are developed in the Balla Limestone at Bohoge 14 miles north-east of Manulla, (Fig. 4, opposite), where they have an oval outcrop measuring about 1/2 mile north to south by 300 yards in an east-west direction. At its northern end. where it exhibits quaquaversal dip, the reef rises from the plain to the west in knoll-like form. Further south the reef has suffered deeper erosion particularly on the western side, but the slope up to the base of the overlying well-bedded limestones is broken at the exposures 600 yards south-south-west of Bohoge by a low north and south cliff of the upper beds of the reef. This cliff has behind it, on the eastern side, a dip slope made up of the upper beds of the reef, before the general westward slope of the ground is restored by the outcrop of the overlying bedded dark calcite mudstones of the Balla Limestone. Movements on the plane of the Manulla fault north of the reef limestone have resulted in steep synclinal folding on an ENE.-WSW. axis of the limestones and the overlying shales, and the preservation of a tongue of the latter on the axis of the syncline. This folding has augmented the quaquaversal dip of the reef limestones at the northern end of their outcrop.

Neither upward nor lateral passage from bedded to reef limestones is exposed. The thickness of the reef limestones is unknown, though they are at least 100 to 125 feet thick. The knoll-like topography of the northern part of the outcrop apparently represents part of the original upper surface of a lenticular deposit. Bedding structures can be seen following the surface topography at the group of exposures at the north-western /end

(62)

end of the reef $(\frac{1}{4}$ mile west of Bohoge), which are of limestones within only a few feet of the top of the reef. The massive, grey, porcellaneous limestones contain numerous large colonies of <u>Lithostrotion pauciradiale</u>, <u>Diphyphyllum fasciculatum</u>, and an unidentified species of <u>Diphyphyllum</u> in addition to rarer specimens of <u>Dibunophyllum</u> and brachiopods. The fossils are partially silicified where they are exposed to atmospheric weathering, but are not silicified where still embedded.

Towards the southern end of the outcrop (600 yards southsouth-west of Bohoge) about 25 feet of grey porcellaneous reef limestones are exposed in the westward facing north and south cliff and on the dip slope behind the cliff. The uppermost beds are within a few feet of the top of the reef limestone and in them bedding structures are easily traced. In the lower 10 to 15 feet exposed bedding is not apparent in the limestone, but may be followed from the dip and strike of the numerous beds of chert in the limestone. Fossils are few at these exposures and only rare specimens of <u>Dibunophyllum</u> and brachiopods were obtained.

In thin section the reef limestone is revealed as an extremely pure, very fine-grained crystalline calcite-mudstone. Rarely it contains fragments of brachiopod shells, productid spines and crinoid ossicles. No algae or polyzoa were observed and secondary dolomitization is absent at all exposures.

The reef limestones contain considerable amounts of black chert which is present at all exposures and usually makes up 30% to 50% of the exposed thickness. The chert occurs in bands and beds from a few inches to a yard in thickness, and there are numerous semi-vertical sheet-like connections between the beds, indicating a secondary origin. The overlying sandstones of the /Upper

(63)

Upper Series suggest themselves as a possible source of silica, though separated from the reef limestone by a total thickness of about 150 feet of limestones and shales.

There is no continuous exposure showing the upward passage of reef limestone into the overlying bedded, shale-parted, dark calcite-mudstones of the Balla Limestone, but this upward passage is obviously a gradual one. The reef limestones have bedding structures in the upper layers, and the difference between the uppermost reef limestones and the lowermost few feet of the overlying limestones (exposed only on the eastern side of the reef) lies chiefly in the well bedded nature, the darker colour, and the smaller proportion of interbedded chert in the latter as compared to the reef limestone. About 15 to 20 feet above the reef limestones the bedded limestones contain shale partings and these are a constant feature through the rest of their exposed thickness.

The average slope of the ground between the highest point of the reef-knoll, and the bed of the stream in the valley cut in the shales on the axis of the syncline, is much less than the average (northerly and north-westerly) dip of the underlying rocks, presumed to be between 10 and 20 degrees from the dips of the uppermost beds of the reef limestones west of Bohoge. and the shales exposed in the banks and bed of the stream. In view of this, and the absence of evidence elsewhere of an unconformity at the base of the shales, the bedded limestones overlying the reef limestones on the eastern side have been drawn as a continuous exposure underlying the shales on the northern side The single exposure between the tongue of shales of the reef. The base and the fault is a bed of blue chert 3 feet thick. of the shales is not exposed.

/Fauna.

Fauna.

Dibunophyllum bipartitum bipartitum (M'Coy)

Diphyphyllum cf. fasciculatum (Fleming)

Diphyphyllum sp.

Lithostrotion pauciradiale (M'Cey) (Diphymorphic type)

医囊的 化化合物 网络拉马马马拉拉马马马

化光电压合金线 医营业素 化乙二基氨酸 希望的第三人称单数

al a san ann ann ann ann agus ann agus ann a

一日十二日 草田林市 日草 网络各位星形的小船工作的船的

Brachythyris sp.

Camarotoechia pleurodon (Phillips)

Productus productus Martin and and a state and and and

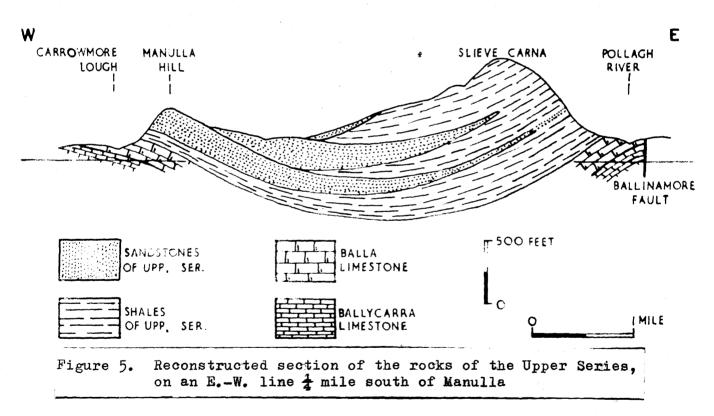
Spirifer sp.

(k) STRATA OF UNCERTAIN AGE

Two isolated exposures, both in the eastern part of the area, at Castleroyan, on the Trimoge River, 4 miles west of Kilkelly; and half a mile south-east of Bruff Cross Roads, 2³/₄ miles south of Kilkelly; are of limestones whose relations with the rocks to the west are uncertain.

At Castleroyan, well-bedded, dolomitized, crinoidal limestone, containing <u>Lithostrotion cf. affine</u> (Fleming) and <u>Lithostrotion sp.</u> may belong to the Aille Limestone.

At Bruff, a quarry showing twelve feet of current-bedded, fine-grained, colitic limestone, with sparsely distributed crincid ossicles, and rare small brachiopods, may be equivalent to the Ballyhean Colite of the western part of the area.



IV. THE UPPER SERIES - SANDSTONES AND SHALES

(a) GENERAL

The contact between the Balla Limestone and the overlying rocks of the Upper Series is nowhere exposed, and the relation between the two Series has been disclosed solely by mapping. Exposures only a few feet each side of the junction show no alternation of facies, and though no limestone breccias have been observed in the shales, the abrupt change in lithology and fauna, from shallow-water limestones with a fauna of corals and brachiopods, to non-calcareous shales and mudstones with a fauna of goniatites and lamellibranchs, suggests in itself a stratigraphical break and probable disconformity.

The Upper Series as a whole exhibits considerable lateral and vertical variation. The lowest group, consisting of shales and mudstones, is about 100 feet thick in the west of the outcrop and thickens eastward reaching a thickness of about 400 feet at the eastern side of the outcrop. In the west of the outcrop the shales and mudstones are overlain by several hundred feet of grits and sandstones, divisible into three groups. The sandstones thin eastwards and north-eastwards, dividing into three distinct beds with intervening shale groups north-east of The eastward thinning of the sandstone beds continues. Balla. the lowest being the most persistent. Each shale group thickens eastwards, and in the east and north-east of the outcrop the Upper Series is made up of shales and mudstones, with rare siltstones (Fig. 5, opposite).

Except in the valley of the stream north of Balla, the base of the Upper Series lies at the foot of a steep scarp. Erosion /of the

(67)

of the sandstones usually gives rise to a steeper scarp than that underlain by shales and mudstones, and where the shales have interbedded sandstones, as on the hillsides north-east of Balla, the outcrop of the sandstones may be recognized by the steeper portion of the scarp which they underlie.

The elevated nature of the ground underlain by the rocks of the Upper Series (ranging up to 868 feet in the north-east of the outcrop), the steep slopes, and the deep gullies where the streams have out into the softer shales, form a marked contrast to the surrounding low-lying, gently-undulating, limestone country.

per en la participation de la construction de la proprieta de la proprieta de la proprieta de la proprieta de l La proprieta de la proprieta de

11.14数。

(b) THE SHALES

Just as the Upper Series as a whole displays considerable lateral and vertical variation, so do the shales and sandstones exhibit less spectacular variations in themselves. The general term "shales" is intended to cover all strate other than the pale-coloured gritty sandstones of the west and south of the outcrop of the Upper Series.

At the western side of the outcrop the shales reach a thickness of about 100 feet where they underlie the lowest sandstone group east of Manulla (Fig. 4, p. 62). The lowest beds seen are exposed on the tongue of shales north of the reef limestone, 300 yards north-west of Bohoge village. They are blue mudstones a few feet above the base of the Upper Series. They are weathered to a soft blue clay, and contain a sparse fauna of goniatites, chonetids and trilobite fragments.

These blue mudstones, which probably total no more than 15 feet in thickness, are overlain by 50 to 60 feet of alternating black, well-bedded, closely jointed, hard and compact mudstones, and ferruginous, fissile, black shales with occasional sooty carbonaceous partings. Individual beds in the mudstones range from an inch to three inches in thickness. Rottenstones up to 6 inches in thickness are interbedded with the shales and mudstones. The road cutting through the scarp 250 yards east of Bohoge (Fig. 4, p. 62) exposes a section the base of which is about 25 feet above the base of the Upper Series. The succession is:-

		Ít.	ins.
4.	Black well-bedded mudstones	26	0
3.	Rottenstone		6
		/2. B1	ack

(69)

		Ít.	ins.
2.	Black fissile shales	4	0
1.	Black well-bedded mudstones	6	0

The base of the section in the roadside quarry 2 mile south of Bohoge is about 40 feet above the base of the Upper Series. The succession is:-

	Ít.	ins.
7. Black fissile ferruginous shales	6	0
6. Rottenstone		4
5. Black well-bedded mudstones	3	0
4. Black mudstones, extensively veined with		
calcite, and with slump-bedding structures	1	8
3. Black well-bedded mudstones	2	0
2. Black mudstones with spheroidal pyritous		
bullions up to 18 inches in diameter	2	0
1. Black well-bedded mudstones	6	0

The alternations of mudstone and shale pass up into brittle thinly bedded slightly ferruginous black shales underlying the lowest sandstone group. About 4 feet of these shales are exposed 1 mile east of Manulla.

The lowest exposed beds on the southern side of the outcrop are seen at several exposures, each of a few feet of shales, just north of the Ballinamore Fault 1 mile west-south-west of Ballinamore. These are soft, papery, sooty-black shales between 20 and 40 feet above the base of the group. These gradually pass up into harder ferruginous, brown-weathering black shales well exposed in the stream section $1\frac{3}{4}$ miles west-south-west of Ballinamore, where two beds of tough blue siltstones each about /a foot

(70)

a foot in thickness are exposed about 200 feet above the base of the shales. The junction between the base of the lower sandstone bed and the underlying shale is exposed in this stream section and in the stream 1 mile west of Ballinamore. At both exposures the junction between shale and sandstone is sharp and at the more westerly exposure there is no alternation of the two facies. The exposures about 1 mile west of Ballinamore is near the tip of the lower group of the sandstone, and from the discontinuous exposures it is possible to reconstruct the following successions-

Approximate thickness in feet

		a subscription of the subs
6.	Fine-grained, pale, iron-stained	
	gritty sandstone	10
5.	Flaky, brittle, thinly bedded black	
	shales	12
4.	Fine-grained, pale, iron-stained	
	gritty sandstone	20
3.	Ferruginous fissile black shales	25
2.	Fine-grained, pale, iron-stained	
	gritty sandstone	8
1.	Ferruginous fissile black shales	40

The base of the section is about 300 feet above the base of the shales, and only the junction between 1. and 2. is exposed.

The shales between the lower and middle sandstone beds are exposed l_2^1 and 2 miles north-east of Balla. They are brittle, flaky, closely-bedded, slightly ferruginous black shales, of a harder and more compact appearance than the shales below the /sandstone

(71)

sandstone group, and with a slighter tendancy to become brown on weathering.

Shales between the middle and upper sandstone beds are exposed 1³ miles south-south-west of sohamore where 4 feet of waterlogged and rotten black ferruginous shale are exposed in the bed of a small stream.

In the east and north-east of the outcrop the shales reach a total thickness of about 1,100 feet. The lowest beds exposed are seen in the stream immediately south of Bushfield, and in another smaller stream 1 mile north-north-east of Bushfield. Beds estimated to be 40 to 70 feet above the base of the Upper Series are exposed at several places in the banks of the stream 200 to 450 yards south-south-east of Bushfield. Well-bedded. hard compact mudstones, greatly resembling those near the base of the Upper Series at Bohoge in the west, occur in beds up to 4 feet in thickness, in alternating succession with fissile. ferruginous, brown-weathering, black shales, in beds up to at least 18 to 20 feet in thickness. Due to the discontinuous nature of the exposures and the highly varied dips it has not been possible to reconstruct the succession. The shales have a rich fauna of crushed goniatites and lamellibranchs, together with rarer chonetids and trilobite fragments. About 1 mile north-north-east of Bushfield several exposures each of a few feet of well-bedded black mudstones are seen in the bed of the No shales are exposed but the profile of the stream stream. and the topography of the valley suggest that the mudstones may be in alternating succession with softer strata.

The alternating series of shales and mudstones passes upwards into brown-weathering ferruginous black shales, with occasional beds of very soft black carbonaceous mudstones up to /several

(72)

several feet in thickness between 150 and 250 feet above the base of the Upper Series. A 3 foot bed of this mudstone, exposed in the stream $\frac{1}{4}$ mile west of Bushfield, about 200 feet above the base of the Upper Series, has a rich fauna of crushed goniatites and plant fragments.

Higher than about 300 feet above the base of the group the shales become less ferruginous, harder, flakier and more brittle than those below, and have a slighter tendency to become brown on weathering. At about 400 feet above the base of the Upper Series 1 mile south-south-west of Bushfield two beds of tough blue siltstones are exposed; the lower bed is about a foot in thickness and is separated by an estimated 30 feet of black flaky shales from the upper bed of siltstone which is about 4 feet thick. These siltstones may be an eastward continuation of the lower sandstone group though there are no exposures between the two. No siltstones were observed at this level in the succession farther north. Exposures of shales higher than 550 feet above the base of the Upper Series are few.

At Carrowntleva $1\frac{1}{4}$ miles north-east of Bohamore beds about 650 feet above the base of the Upper Series are exposed in a small stream where 8 inches of silty micaceous shale is seen underlying 1 foot of current-bedded, rusty-weathering, muddy, micaceous siltstone. The exposures $\frac{3}{4}$ mile north-west of Bohamore are of beds about 850 feet above the base of the Upper Series. These are slightly ferruginous black shales and shaly mudstones, with occasional beds up to a foot in thickness of blue mudstones with cubes of pyrite, and flattened pyritous concretions about an inch in diameter. About 1 mile south of Bohamore black, fissile, slightly ferruginous shales about 900 /feet

(73)

feet from the base of the Upper Series are exposed at the lower end of a stream gully.

The highest beds, exposed on the axis of the syncline at Bohamore are slightly ferruginous, thinly bedded, flaky black shales, with occasional beds up to a foot in thickness of black shaly mudstones.

Fossils are scarce in the shales and mudstones, except at a few localities, all within 300 feet of the base of the Upper Series. Goniatites and lamellibranchs are crushed, and (apart from the goniatites of the lowest mudstones exposed near Bohoge) both goniatites and lamellibranchs are partially replaced by limonite. The brachiopods (all small chonetids), though uncrushed, have been totally replaced by ferruginous substances, as have the rare trilobite fragments. Identifiable fossils were found at only five localities. These were:

1. At Bohoge, 300 yards north-west of Bohoge village, $l_2^{\frac{1}{2}}$ miles north-east of Manulla, where a bed of heavily weathered, soft, blue mudstone a few feet above the base of the Upper Series, is exposed on the northern side of the steep-sided valley out by the small stream. The mudstone contains weathered and crushed specimens of goniatites of the <u>Neoglyphioceras spirale</u> (Phillips) group, together with small chonetids and rare trilobite fragments.

2. A little south of the smithy at Bushfield, where from ferruginous shales of the northernmost exposure in the stream about 50 feet above the base of the Upper Series - the following fauna was collected:

Chonetid (small)

cf. <u>Aviculopecten losseni</u> von Koenen <u>Posidonia corrugata</u> R. Etheridge, Jun. cf. <u>Pseudamusium concentrico-lineatum</u> Hind

Goniatites of <u>Neoglyphioceras spirale</u> (Phillips) group possibly <u>Glyphioceras granosum</u> (Portlock) <u>Sudeticeras sp.</u> (finely crenulate and with radial striae)

Trilobite fragments

3. About 1 mile north-west of Bushfield smithy, where in soft black mudstones approximately 200 feet from the base of the Upper Series <u>Sudeticeras sp</u>. was found in association with plant fragments.

4. A quarry south of the road 2 miles south of Bohola, where <u>Posidoniella cf. laevis</u> (Brown) was collected from the 12 feet of ferruginous shales about 250 feet above the base of the Upper Series.

5. An isolated exposure north of the road 2 miles south-southwest of Bohola, where from 4 feet of brittle, thinly-bedded, slightly ferruginous, black shales about 300 feet above the base of the Upper Series <u>Posidoniella cf. laevis</u> (Brown) and an unidentified species of <u>Eumorphoceras</u> of a low E_1 type were collected.

Black ferruginous shales about 300 feet above the base of the Upper Series exposed in the stream $\frac{5}{4}$ mile north of Bushfield yielded unidentifiable plant fragments and a few fragments of /lamellibranchs

(75)

lamellibranchs. Lamellibranch fragments were also collected from black ferruginous shales at the exposures $1\frac{3}{4}$ miles north of Bushfield and $1\frac{1}{2}$ miles north-north-east of Bushfield.

No fossils are recorded in shales or mudstones at higher herizons.

And the second second

(76)

(c) THE SANDSTONES

The sandstones are divisible into three groups, each group reaching its greatest thickness in the south-west of the outcrop, on the axis of the syncline south-east and east of Here the lowest group is about 240 feet thick and Manulla. the middle group about 300 feet thick. The uppermost group is not exposed but probably has a maximum thickness of about 200 feet. Traced northwards the groups thin rapidly until they meet the Manulla Fault. Eastwards the groups thin more slowly in the country north of Balla, but north-east of Balla the thinning is more rapid, and the groups become separated by black shales. The rapid eastward thinning of the sandstones continues. the lowest group being the most persistent. Much of the northward and eastward thinning appears to take place by lensing of individual beds of sandstone, for only at the eastern tip of the lowest sendstone group is there any appearance of interfingering and alternation of shales and sandstones. and lateral passage of the sandstone into siltstones exposed southwest of Bushfield.

The sandstones are massive, well-bedded (occasionally current-bedded), and well-jointed rocks, usually suffering from limonitic staining, though unweathered specimens are occasionally of a uniform pale cream colour. Usually the rock is stained throughout, but the coarser beds of the western outcrop of the lowest group show typical incipient spheroidal "blue-hearted" weathering. There is a general eastward diminution in grainsize in each of the two lower groups. The numerous large boulders of sandstone in the drift overlying the outcrop, suggest that an eastward diminution in grain-size takes place in the /upper

(77)

uppermost group also.

At the west of the outcrop the lowermost and uppermost few feet of the lowest sandstone group are finer grained than the beds lying between. Beds a few feet above the base of the group are exposed at Carrowkeel 1 mile south-east of Manulla. The grains in these ill-sorted sandstones rarely reach 0.4 mm. in size. These basal beds, which are estimated to be only 15 to 20 feet in thickness, are overlain by coarse felspathic grits well exposed between Carrowkeel and the summit of Manulla Hill. The grains in these grits often reach 1.5 mm. in size and this coarseness is maintained through almost the full thickness of the group where exposed on slopes of Manulla Hill. Currentbedding occurs in the exposure $1\frac{1}{4}$ miles due east of Manulla.

The sandstones exposed at the foot of the eastern slope of Manulla Hill $1\frac{1}{2}$ miles east-north-east of Manulla are near the junction of the lower and middle sandstone groups. In these beds the grains rarely reach 0.3 mm. in size and there are rare partings of fissile, micaceous, silty, black shales between the beds of ferruginous sandstone. Erosion of these fine-grained beds gives rise to a well-marked north and south valley feature a feature which is repeated to the east, $1\frac{1}{2}$ to $2\frac{1}{2}$ miles north of Balla, at the junction of the middle and upper sandstone groups, though the underlying strata are not exposed.

A gradual overall diminution in grain-size in the sandstones of the lower group takes place between the exposures north-northeast of Balla - where the largest grains measure about 0.7 mm., eastwards to the tip of the lower group - where the grains rarely reach 0.4 mm.

Exposures of beds in the lower half of the middle sandstone group $1\frac{3}{4}$ miles east-north-east of Manulla are ill-sorted grits /with with grains up to 1.5 mm. in size. The exposure $l_{\pm}^{\frac{3}{4}}$ miles west of Ballinamore is of 10 feet of current-bedded rusty sandstones in which the grains rarely reach 0.4 mm. in size.

Petrographically the sandstones of the Upper Series differ from those of the Lower Series in a higher concentration of felspars (mainly microcline and microperthite, often heavily weathered), and in the greater angularity of the quartz grains. The fine-grained sandstones at the junction of the lower and middle sandstone groups have thin films of mud between the grains. The fine-grained sandstones at the eastern tip of the lowest group have a matrix of clay minerals, but thin section reveals that this has resulted from a breakdown of the felspars.

No fossils were found in the sandstones.

The crescentic outcrop of "Carboniferous Basal Sandstone" marked on Ordnance Survey One Inch Sheet 75 at Ballinamore is a ridge of glacial drift unusual in consisting of large, angular boulders of sandstone set in a matrix of almost pure sand of similar colour and grain-size. No rock occurs <u>in situ</u>, but in their comparatively high felspar content, the angularity of the fragments and the limonitic staining, they resemble the sandstones of the Upper Series rather than the Basal sandstones of the Lewer Series, and were derived from the "solid" eutorops to the morth.

(19)

a state in the second of the second of the second second second second second second second second second second

电子性意义 建建合成的 化合连接机 机拉拉机 化拉丁酮 化自己分子 化合金合金

CARLE A

V. THE AGE OF THE STRATA

Of the faunas of the Basal Sandstone, the Lough Akeel Oolite and the Castlebar River Limestone, no single fossil, nor the assemblages as a whole, give any exact indication of the horison. (<u>Tylothyris</u> is found in beds ranging up to, and including, those of a demonstrable D zone age, both in this and other areas in north-western Ireland).

The first fossil which gives any indication of the age of the containing limestone is <u>Thysanophyllum pseudovermiculare</u>, which is found at the base of the succeeding Aille Limestone, which suggests, by comparison with beds in the north-west of England, an horizon low in the <u>Composita gregaria</u> sub-zone of Garwood's <u>Athyris glabistria</u> zone. Species of lithostrotiontids are found, in limestones of suitable lithology, throughout the rest of the limestone succession, i.e. in all limestones higher than the top of the Castlebar River Limestone.

There is no proof of the age of the beds below this <u>Thysanophyllum pseudovermiculare horizon</u>; but there is a continuity of sequence from the basal sandstone upwards, and the basal unconformity may thus be correlated with the widespread mid-Avonian (sub-Visean) unconformity seen elsewhere in Ireland and across the Irish Sea, the Basal Sandstone and the two succeeding Limestones being laid down within Visean times.

The association of species of fasciculate lithostrotiontids with large caniniids in the Aille Limestone suggests in itself a high $c_{2}s_{1}$ age, supported by the presence of <u>Carcinophyllum</u> simplex.

The fauna of the succeeding Barney Limestone, consisting principally of many species of cerioid and fasciculate /lithostrotiontids

(80)

lithostrotiontids, and several species of <u>Linoproductus</u>, (including one comparable with Vaughan's <u>Linoproductus corrugatohemisphaericus mut. S</u>) suggests a mid-Visean horizon. <u>Carcinophyllum simplex</u> is found in the lower beds, and <u>Composita</u> <u>ficodeś</u> in the uppermost beds, only. In the Sligo syncline, north of the Ox Mountains, <u>Lithostrotion portlocki</u> was collected by Oswald from the Ballyshannon Limestone, to which he ascribes a C_2S_1 age.

The Ballyhean Colite fauna of one species of fasciculate Lithostrotion and one species of <u>Syringopora</u> sheds no light on the exact age of that horizon. However, the occurrence of <u>Davidsonina carbonaria</u> in association with <u>Composita ficoides</u> in the immediately overlying, lowest, beds of the Ballycarra Limestone would seem to indicate unequivocally an S₂ age for that part of the succession.

Oswald records no fossils giving a direct indication of an S_2 age for any of the rocks of the Sligo syncline, but he was able to correlate the Mullaghmore sandstone lying midway in his 4,000 foot, principally calcareous, succession, with the Kesh Sandstone of the Omagh Syncline, in which <u>Davidsonina carbonaria</u> was discovered by Simpson.

The succeeding Ballycarra Limestone falls into a zone certainly not older than S₂, yet at many horizons the fauna possesses facies similar to that of the Aille Limestone, and the fauna is at first glance deceptively like that of the lower Caninia zone. The association of fasciculate lithostrotiontids, caninids, large pustulids, and <u>Tylothyris</u> is familiar from beds eight hundred feet beneath the Ballycarra Limestone. In detail the assemblage differs. <u>Lithostrotion pauciradiale</u> is found throughout the whole thickness of this group, <u>Caninia subibicina</u> /in the

(81)

in the uppermost 250 feet, and <u>Lithostrotion junceum</u> and <u>Dibunophyllum bipartitum bipartitum</u> in the uppermost 150 feet. A D age may be ascribed with certainty to the uppermost 150 feet of the Ballycarra Limestone at least. An interesting occurrence is that of <u>Daviesiella carinata</u> in beds of coarse crinoid debris about 100 feet below the top of the group, (in association with <u>Dibunophyllum bipartitum bipartitum</u> amongst other fossils), a fossil recorded in, and indeed diagnostic of, rocks belonging to the C_2S_1 mone in the north of England. The position of the dividing-line between the S_2 and D zones is no clearer than that of the division between the C_2S_1 and S_2 zones lower in the succession.

The occurrence of <u>Dibunophyllum</u> together with <u>Lithostrotion</u> <u>junceum</u> in the Balla Limestone indicates that it too falls into the D zone. <u>Productus redesdalensis</u> found in these limestones, is found in rocks of D_1 and D_2 age, including the Hurlet Limestone, in Northumberland and Scotland. <u>Dibunophyllum</u> occurs also in the reef limestones.

In the Sligo syncline, Oswald's Mullaghmore Sandstone is succeeded by a calcareous shale, the Benbulben shale. The shale is overlain in turn by the Glencar Limestone from which Oswald records a single specimen of <u>Dibunophyllum</u>. The Glencar Limestone like the Ballycarra Limestone, contains a facies fauna highly reminiscent of the Caninia zone. The succeeding Dartry Limestone has developments of reef limestone within it. The Dartry Limestone itself contains <u>Lithostrotion junceum</u>, and Oswald collected <u>Dibunophyllum</u> from below the reef limestones.

Goniatites of the <u>Neoglyphioceras</u> spirale group occurring a few feet above the base of the Upper Series are indicative of a P₂ horizon. There is no marked unconformity between lime-/stones

(82)

stones and shales, and an indeterminate thickness of the upper part of the limestone succession may have been laid down in D_2 times.

The occurrence of a species of <u>Sudeticeras</u> in association with goniatites of the <u>Neoglyphioceras spirale</u> group 50 feet above the base of the shales, and of <u>Sudeticeras</u> alone 200 feet above the base of the shales, confirms that the lowermost 200 feet of the Upper Series, at least, belong to the P₂ sone. In shales 300 feet above the base of the Upper Series, specimens of a species of <u>Eumorphoceras</u> of a type suggesting a low E₁ sone occur. The precise position of the P₂-E₁ boundary is uncertain; and the age of the higher strata, from which no fossils have been obtained, remains unknown.

and the second second and the state of the second second second second second second second second second second

And the second second

and a state of the state of the

te de l'Altre d'Altre de la comptementatione and altre de la comptementation de la comptementation de la compte

The chair was a first the second of the second second the second second second second second second second second

te de la sector de la constanción de la sector de la sector

Child international and the second of the

(83)

VI. THE SILLS

Five sills of olivine dolerite are intruded into strate of the Lower Series. All seem to be non-transgressive, the strike in each case running with that of the surrounding country rock.

The lowest, in terms of stratigraphical horizon, occurs between Lough Mallard and Derrycoosh, some $2\frac{1}{2}$ miles west of Castlebar. The sill is just over $\frac{1}{2}$ mile in length, and reaches a maximum thickness of approximately 35 feet. It is intruded at the base of the Carboniferous Basal Sandstone, and lies between it and the underlying pebbly sandstones of the Old Red Sandstone series.

A sill exposed for a mile with a maximum thickness of approximately 30 feet is intruded into the Basal Sandstone some 40 feet above the base, $\frac{1}{2}$ mile south of the village of Park 5 miles north-east of Castlebar.

Two sills follow the junction of the Lough Akeel Golite and the Castlebar River Limestone. Of these the smaller lies just south of Dooncastle, $2\frac{1}{2}$ miles east of Westport, and is just over $\frac{1}{2}$ mile in length, and about 30 feet in maximum thickness. The larger runs a total distance of $4\frac{5}{4}$ miles east-north-eastwards to the village of Turlough. It reaches a maximum thickness of about 100 feet. Its outcrop follows a topographically long, low ridge.

The fifth sill is intruded into the limestones of the Aille Limestone group, 200 feet above the base of the group, at Knockatemple, $2\frac{1}{2}$ miles west-south-west of Bohola. It is $\frac{3}{4}$ mile in length, and reaches a maximum thickness of approximately 40 feet.

The sills are all composed of the same type of olivine /dolerite.

(84)

dolerite. The augite in all sections examined is titaniferous, the colouring being sufficiently strong in some sections to warrant use of the term "titanaugite". The augite encloses the laths of plagioclase in typical ophitic texture. The olivine is quite unaltered in unweathered specimens.

An exposure in the bed of the Clydagh River at the eastern end of the northern side of the sill south of Park, 5 miles north-east of Castlebar, shows a contact of the sill with the Basal Sandstone. The effects of the sudden chilling of the magma extend for several feet into the sill, with the formation of a black, almost opaque, basic glass, containing small crystals of plagioclase and augite, in imperfect variolitic texture near the contact, and in intersertal texture farther away.

The contact-metamorphic effects of the sill extend for only a few inches into the sandstone, which is indurated and the original bedding is obscured. Thin sections reveal the rock to have been shattered close to the contact, most noticeably along a series of planes inclined at a low angle away from the sill. These shatter-planes are infilled by calcite. Boundaries between quartz and felspar are crenulate, due to corrosion. The felspars themselves are clouded, an effect which seems to be due to the growth of a great number of tiny inclusions.

Close to the contact the spaces between the sandstone grains are often occupied by "strings" of small magnetite crystals, and large skeletal crystals of ore material, are developed in the sandstone at the actual contact.

No contacts between sills and limestones were seen on the area, everywhere they are obscured by drift or overburden.

Dolerites of a similar petrographic type to those of the sills are represented both in areas of Carboniferous and of /Tertiary

Tertiary igneous activity in Britain. The sills possess no feature which would lend itself to their being ascribed to one period rather than the other.

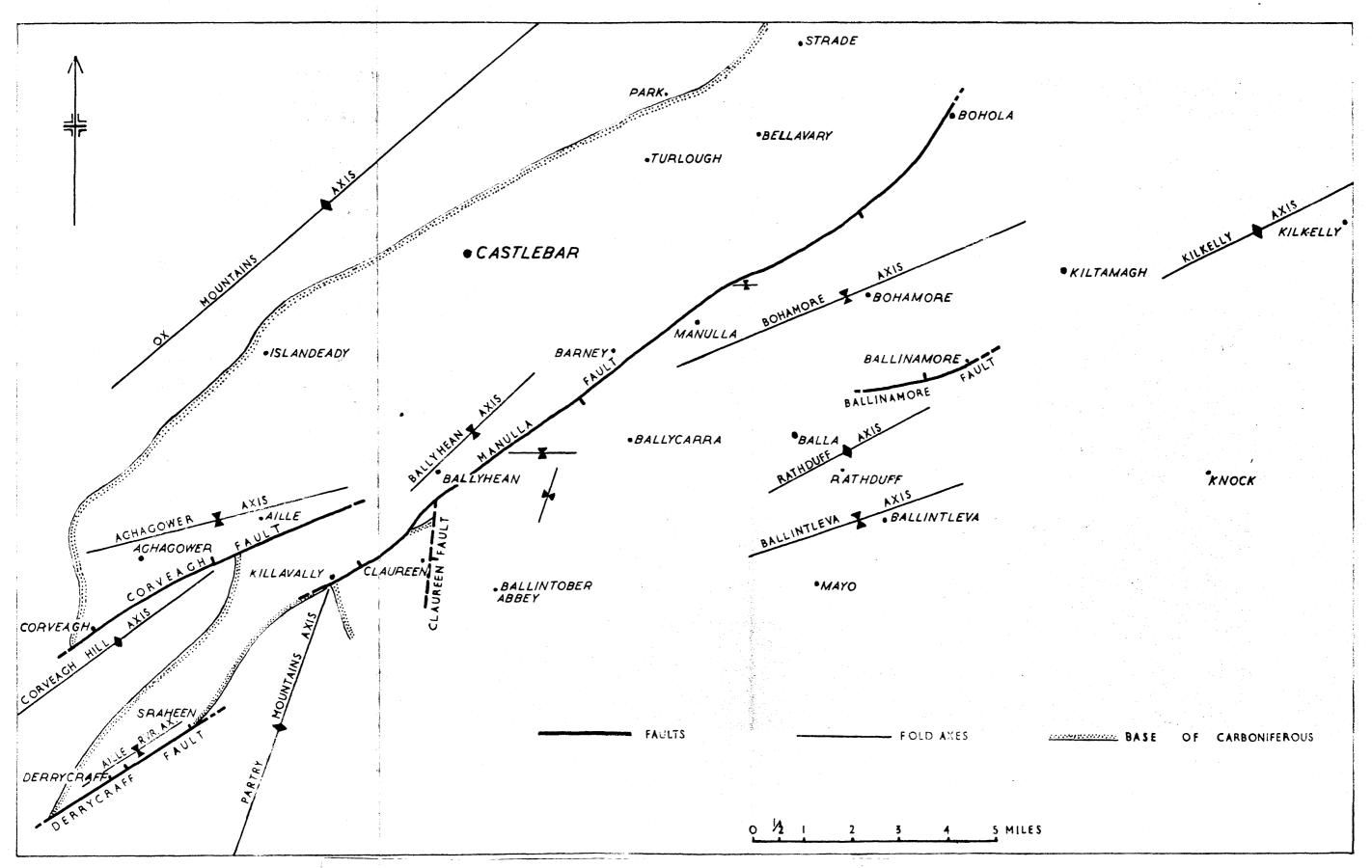


Figure 6. Structural map of the Castlebar Syncline showing fold-axes and faults

VII. STRUCTURE

(a) <u>GENERAL</u>

The map reveals the structure of the area to be essentially that of a syncline having a variable degree of pitch in a general east-north-easterly direction. In detail a number of subsidiary folds complicate the major structure, and there has been some disturbance by faulting. The structures are of Armorican age, however, over most of the area both folding and faulting show a general Caledonoid trend paralleling the Ox and Curlew Mountain axes (Fig. 6, opposite).

The Carboniferous rocks of this part of North-West Ireland overstepped the axes of the Ox, Curlew and Partry Mountains. During one or more phases of the Armorican orogeny strong NW.-SE. compression on the metamorphic basement rocks first resulted in the folding of these basement rocks and the overlying Carboniferous strata into a number of broad synclines with intervening anticlines. The synclines, of which the Castlebar syncline is one, are now occupied by Carboniferous strata, while erosion has removed much of the Carboniferous cover over the anticlinal axes. Thus the northern side and western tip of the Castlebar syncline are bounded by a rim of metamorphic rocks, except in the region a few miles north-west of Castlebar, where the metamorphic rocks still carry a cover of Old Red Sandstone strata.

When the faults of the area are studied in a direct relationship to the Carboniferous strata they affect they sometimes exhibit considerable obliquity to the strike of the latter, nevertheless they show a general parallelism to the anticlinal axes of the Ox and Curlew Mountains over most of the /area

(87)

area and to the axis of the Partry Mountains in the south-west With respect to the overall pattern of folding of the area. they are in fact strike faults, fracture having taken place parallel to the uprising anticlinal axes. The Corveagh Fault is associated with the uprising of the Corveagh Hill axis: the Manulla Fault east of Ballyhean with the uprising of the Ox Nountains axis: the Ballinamore Fault with the uprising of the Curlew Mountains axis; and the Manulla Fault west of Ballyhean. the Claureen Fault, and the Derrycraff Fault with the uprising of the Partry Mountains axis. The faulting took place after the initial gentle synclinal folding, as a result either of fracture in the basement rocks consequent on increasing deformation or of differential movement of the basement and the overlying Carboniferous rocks. The Ox Mountains are bounded on their northern side by a fault parallel to their axis (Oswald 1955), and a series of faults parallel to the axis exists in the Ox Mountains themselves.

The structures in the basement of relatively rigid metamorphic rocks were therefore the major controlling influence in the development of structures in the overlying Carboniferous rocks of this area.

In the south-west of the area, in the Ballintober-Ballycarra region, the folding swings through a NW.-SE. to a N.-S. direction; again controlled by the underlying structures, the nature of which is revealed in the metamorphic rocks of the nearby Partry Mountains, whose axis has a general NNE.-SSW. direction. The rocks of the Partry Mountains have many faults parallel to the axis, and it is to this series of faults that the Claureen Fault belongs, mechanically at least, and possibly in age also.

(88)

Five normal faults affect the rocks of the area (Fig. 6, p = 87):-

1. The Corveagh Fault at the western end of the area. The maximum measurable throw of this fault is approximately 500 feet, in the region south of Aille.

2. The Derrycraff Fault, in the extreme south-west of the area. The throw of this fault is at least 100 to 150 feet, east of Derrycraff.

3. The Claureen Fault, south of Ballyhean. The downthrow on the eastern side of this fault remains roughly constant at approximately 900 feet throughout the whole of that part of the fault lying inside the area.

4. The Manulla Fault, which extends across the area from Killavally in the south-west to Bohola in the north-east.

West of the junction of the fault with the Claureen Fault (Fig. 3, p.29), the downthrow is to the northern side, being at a maximum of at least 900 feet immediately west of the junction. Westwards from the junction the throw gradually decreases and the fault is thought to die out in the Carboniferous Basal sandstones of the Aille River valley south-west of Killavally.

Immediately east of the junction with the Claureen Fault the throw is probably very slight. There are no exposures to the southern side of the Manulla Fault here, and it is impossible to be sure which side is downthrown. The presence and position of the fault are clearly indicated by the course of a valley produced by erosion along the fault plane. This valley has to its northern side a persistent low fault scarp. Tracing the /fault fault still further eastwards into the country south-west of Ballyhean, it is possible to say with certainty that the southern side of the fault is the downthrow side. Further east the southern side of the fault remains the downthrow side until the fault leaves the area at Bohola. The throw reaches a maximum at Boleyard, approximately 3 miles south-west of Bohola, where it is approximately 1,600 feet. From this point the throw shows a gradual diminution eastward, and at Bohola it is approximately 900 feet.

An exposure of the fault-plane itself, the only exposure of a fault-plane on the area, occurs $\frac{1}{2}$ mile east-south-east of Ballyhean, (Fig. 3, p. 29). The exposure measures approximately 20 feet in a direction at right angles to the fault and is wholly composed of brecciated limestone, (originally crinoidal limestones of the Barney Limestone), which has been recemented by calcite. No trace of original bedding or other structures remains, the limestone fragments are extensively recrystallized, and the only fossils observed were rare comminuted crinoid fragments.

The effects of the Claureen Fault, and of the Manulla Fault west of the junction of the two faults, are closely connected. Between them lies a triangular horst-like block of schistose Lower Paleozoic rocks, carrying over much of their surface an unconformable thin "skin" of Carboniferous Basal sandstone. 5. The Ballinamore Fault. Where this fault brings limestone of the Ballycarra Limestone against shales of the Upper Series the throw is approximately 400 feet.

Much of the outcrop of the shales and sandstones of the Upper Series lies in the graben between this fault and the eastern part of the Manulla Fault.

/On the

On the geological map of north-west Ireland as a whole, the sandstones and shales of the Upper Series, the highest beds of the Castlebar syncline, appear to lie on a westward continuation of the Curlew Mountains axis. However, the anticlinal axis at the eastern end of the Curlew Mountains turns fron an K .- W. to an almost NE .- SW. direction, and the rocks of the Upper Series lie on the axis of the syncline between the anticlinal axes of the Ox and Curlew Mountains. The position of the rocks in the graben between the faults has assisted in their preservation in their present position. The two faults lie sub-parallel to the strike of the general folding and are related to the latter. the Manulla Fault east of Ballyhean being a fracture associated with the uprising of the Ox Mountains axis, and the Ballinamore Fault with that of the Curlew Mountains axis. Unfortunately owing to lack of exposures there is no evidence as to how far the Ballinamore Fault continues into the limestone country around Kiltamagh.

AT A REAL PROVIDED THE REAL AND A MARK OF THE AREA THE CONTRACT OF THE REAL AND A MARK OF THE REAL AND A MARK OF

n de la companya de Anna de la companya d

(c) THE FOLDING

Seven subsidiary fold axes may be recognized (Fig. 6, p.87);-

1. The Aille River synclinal axis in the extreme south-west of the area. At the south-western end of this axis associated minor anticlinal and synclinal axes to the north-west have resulted in a marked widening of the outcrop of the Carboniferous basal sandstones.

2. The Aghagower synclinal axis at the western end of the area. This unites with the axis of 3. below, west of Ballyhean.

3. The Ballyhean synclinal axis.

4. The Bohamore synclinal axis, running NE.-SW. across the outcrop of the Upper Series.

5. The Kilkelly anticlinal axis, at the eastern end of the Curlew Mountains.

6. The Rathduff anticlinal axis, south of Balla. This appears to be a continuation of the Kilkelly axis, but there are no exposures between Rathduff and the Carboniferous basal sandstones of the western tip of the Curlew Mountains.

7. The Ballintleva synclinal axis, north of Mayo. This axis may run eastwards into the region of the exposures south-east of Knock.

In addition to the above many relatively minor fold axes affect the rocks of the area. Prominent among these are the N.-S., NE.-SW., and E.-W. axes of the region south of the Manulla Fault west of Ballycarra. The folding on E.-W. axes south of the Manulla Fault 2 miles west of Ballycarra, is secondary folding produced by movement on the fault-plane. Between the /northern

(92)

northern end of the reef limestone and the Manulla Fault (2 miles north-east of Manulla), a small syncline with an ENE,-WSW. axis is also a secondary folding effect produced by movements on the fault-plane (Fig. 4, p. 62). The dips on the limbs range up to 45° and the shales of the Upper Series are preserved on the axis of the syncline. A little east of Barney movement on the Manulla Fault has produced a reversal of regional dip on each side of the fault-plane. Elsewhere the effect of the faults has been a steepening of an already-existing regional dip.

Except in the neighbourhood of the faults the angle of dip is usually low. Five to ten degrees of dip is usual for rocks of the Lower Series where these crop out, except the reef limestones which exhibit dips up to twenty five degrees. Up to fifteen degrees of dip is usual on the outcrop of the Upper Series, except at the western end of the outcrop, where the shales rest on the bedded limestones overlying the reef, and where the dip averages twenty five to thirty degrees.

The shales of the Upper Series, as mapped, appear to show, considerable local folding. The apparent diversity of dips occasionally exhibited over quite a small area may be due to puckering of the incompetent strata, and in part to surface disturbance of the strata by glacial action.

(93)

化化合物 建苯甲酸 化结合效率 化合同分离剂 化合同分析 计自己的 化化合物素 法安排

na haan dha shekara ah aharan ah aharan kara bara bara aharan da ba

VIII. HISTORY OF DEPOSITION

Though the conglomerate at the base of the Carboniferous rocks of this area is quite thin, and the basal sandstone of only mederate thickness and lacking current bedding: yet the pebble beds of the basal sandstone and the coarse deposits of angular quartzes which overlie the basal sandstones in the north of the area. and the current-bedded nature of the Lough Akeel Oolite. suggest that the sea which covered the area in Mid-Avonian times could not. at first, have been of any great depth. At this stage of the geological history the deposits were accumulating in a sea, which though shallow, overstepped the pre-Carboniferous recks of the present-day Ox Mountains, as well as those of the mountains of the country south of Clew Bay, as is shown by the presence of the two outliers of Carboniferous basal conglemerate on the Fornamore plateau, 6 miles south-west of Derrycraff. which rest horizontally and with unconformity on the Lower Deposition was at this time Paleozoic rocks (Turner 1952). taking place north of the Ox Mountains in the Clew Bay. Ballina. and Sligo synclines.

The Carboniferous limestones accumulated in what finally became a deep basin of sedimentation, the limits of which extended far beyond the confines of the area which forms the subject of this thesis. Oswald (1955) has noted that in the eastern part of the Sligo syncline the Ox Mountains axis exerted an anticlinal effect during the deposition of the strata, resulting in a thinning of the lower members of his succession. The axes of the Ox and Curlew Mountains did not make their presence felt in the Castlebar area during the laying down of the sediments, but the pebble beds of the Lough Akeel Oolite, /which

(94)

which thicken northeastwards, suggest a source of detritus lying north-east of their present outcrop, and are a possible reflection of the anticlinal effect noted by Oswald. The Aille Limestone in the region between the faults north of Killavally appears to be reduced to two-thirds of the thickness developed on the north orop of the group between Aghagower and Bohola, though the rocks do not differ lithologically from those of the north orop. The "mud-pellet" limestones of the Castlebar River Limestone, the abundant coral faunas of the Aille and Barney Limestones, the presence of colitic horizons, and the frequency of detrital quartz throughout these members, are a demonstration of the shallow-water nature of the deposition.

That conditions during Mid-Visean times became even more shallow is indicated by the development of colitic horizons in the upper beds of the Barney Limestone, and by the occurrence of graded-bedding structures in the fragmental limestones. consequent on sharp changes in current velocity in a shallow-These features foreshadow the conditions water environment. under which the Ballyhean Oolite was laid down. The beds both immediately underlying and overlying the Ballyhean Oolite contain Composita ficoides, the overlying beds having Davidsonina There therefore seems a possibility of the carbonaria also. correlation of the Ballyhean Oolite with the shallow-water "Calp" sandstones of the Sligo and Omagh synclines (Oswald 1955 and Simpson 1955). In the Omagh syncline the Clonelly ("Calp") Sandstone, a mainly calcareous sandstone, contains developments of sandy colitic limestone, and from it Simpson records Davidsonina carbonaria and Composita cf. ficoides.

Following this phase there was a gradual return to conditions of rather deeper water. The lower beds of the Ballycarra /Limestone

(95)

Limestone have thin beds of colite, and there is a development of shallow-water, mud-pellet limestones 50 to 80 feet above the base of the group. As during the laying down of the Aille and Barney Limestones, conditions during the deposition of the rest of the Ballycarra Limestone remained relatively shallow. Detrital quartz is a constant feature of the limestones, which have a rich fauna of corals, none of which show evidence of having moved far, if at all, from position of growth. The finegrained crinoidal limestones of all but the lowest 100 feet contain beds consisting largely of coarse crinoid debris. The rapid changes in grain size in these beds, both laterally and vertically suggest the equally abrupt changes in current velocity associated with a shallowing of deposition.

The latter conclusion is strengthened by consideration of the types of lithology exhibited by the strata of the Balla Limestone. These fine-grained dark limestones, which have developments of colite, mud-pellet rocks, and calcareous shales throughout, have all the appearances of a shallow-water deposit laid down under relatively tranquil conditions. The fauna, though sparse, is however that of an open-sea rather than an estuarine, brackish, or lagoonal deposit.

No exposure showing lateral or vertical passage of the bedded Balla Limestone into reef limestone exists, but the vertical passage from reef limestone into bedded limestone is seen at the western side of the reef. The knoll-like form of the reef is a sedimentation feature, the bedding at the northern end of the reef closely follows surface topography (Fig. 4, p.62), and the present topography represents to some extent at least the original upper surface of the reef.

The succeeding shales show little or no angular unconformity /with

(96)

with respect to the Balla Limestone, yet the junction, though nowhere exposed, must be an abrupt one. If, as in the Sligo syncline to the north (Oswald 1955), the reef and the bedded limestones in which it is developed are of D_1 age, then the stratigraphical break between limestone and shale represents at least the whole of the D_2 (P_1) zone. If limestones of D_2 age are present here, then the break is relatively smaller.

The Bollandian and Namurian rocks of this area are typical shallow-water shales, mudstones, siltstones and sandstones, having in the lowermost third a sparse goniatite-lamellibranch fauna. The lowest mudstone-shale group appears to be persistent, unlike the lowest shales of the Glenade beds in the Sligo syncline (Oswald 1955) which are overstepped by the succeeding sandstone.

The onset of this sandstone-shale sedimentation phase in North-Western Ireland is diachronous, being later in this area than in the Cuilcagh and Clogher-Slieve Beagh areas (Padget 1953. 1951), 50 to 80 miles to the east. The fauna of the lowest shales of the "Yoredale Beds" of the Clogher-Slieve Beagh area. about 80 miles east-north-east of Castlebar, (Padget 1951), is indicative of a B, age for the beds. On Cuilcagh mountain 50 miles east-north-east of Castlebar the lowest shales, which overlie 300 to 400 feet of "Yoredale sandstone", contain a Plb zone fauna, (Padget 1953). Padget suggests that the underlying sandstone may be, in part at least, of Pla age. In the Castlebar syncline the lowest shale is of P₂ age. Thus the onset of the phase seems from a consideration of the three areas, to be progressively later westwards - an offlap phenomenon implying relative uplift, first in the east and then travelling westwards with a gradual retreat of the sea to the west.

The fact

(97)

The fact that the sandstones of the Upper Series become finer in grain-size, thin, and finally die out to the north and east suggests a source of supply of material to the south-west of the present outcrop, possibly in the region of, or beyond, the Galway massif.

1 49

2. R. L. Second

IX. ACKNOWLEDGEMENTS

The writer wishes to express his gratitude to his supervisor, Professor T. Neville George, for his guidance, and a wealth of constructive criticism at every stage of the work. He wishes to express his thanks also to Dr. E. D. Currie and Dr. J. Weir for their assistance in the identification of the Bollandian and Namurian faunas.

a kana sa sa sa sa

and the second second

The second se

en 12 Mar 2 Mar Mar 2 Mar Mar 2 Mar

n 1999 ya na manang kanang kanang

Latte to the second the second s

(99)

X. . <u>REFERENCES</u>

Bisat, W. S. 19	24. The Carboniferous Goniatites of Northern
and the second	England and their Zones. Proc. Yorks. Geol.
	<u>Soc.</u> , 20, 40-124.
Bishopp, D. W.	1950. Some Upper and Lower Limits of the
	Devonian System in Ireland with proposed
	corrections to Maps. P.R.I.A., 53B, 25-32.
Cope, F. W. 195	0. On <u>Daviesiella carinata</u> , Garwood. <u>Proc</u> .
	Yorks. Geol. Soc., 23, 779-790.
Dixon, E. L. ar	nd Vaughan, A. 1911. The Carboniferous
	Succession in Gower. <u>Q.J.G.S</u> ., 67, 477-571.
Douglas, J. A.	1909. The Carboniferous Limestone of County
- A	Clare. Q.J.G.S., 65, 538-583.
Edwards, H. M.	and Haime, J. 1850, 1852. The British Fossil
	Corals, Pts 1 and 3. Mon. Pal. Soc.
•	1912. The Lower Carboniferous Succession in
	North-West England. <u>G.J.G.S</u> ., 68, 449-586.
George, T. N. 1	.953. The Lower Carboniferous Rocks of North-
	Western Ireland. Adv. Sci., 9, 65-73.
Griffith, R. 18	38. Geological Map of Ireland to accompany the
	report of the Railway Commissioners 1837.
	Dublin.
Hill, D. 1938-4	1. The Carboniferous Rugose Corals of Scotland.
	Mon. Pal. Soc.
•	938. Rugose Corals from the Mid-Avonian
	Limestones of West Glamorgan. Ann. Mag. Nat.
•	<u>Hist.</u> , 11, 1, 15-21.
•	68. Geological Map of Ireland. Dublin.
Kinahan, G. H.	and Symes, R. G. 1871. Explanatory Memoir to
	/accompany

(100)

accompany Sheets 86, 87, 88, and Eastern part of 85 of the Maps of the Geological Survey of Ireland. Dublin.

- _, ___, Wilkinson, S. B., Nolan, J. and Leonard, H. 1876. Explanatory Memoir to accompany Sheets 73 and 74 (in part), 83 and 84 of the Maps of the Geological Survey of Ireland. Dublin.
- Lewis, H. P. 1924. Upper Visean Corals of the genus <u>Caninia</u>. Q.J.G.S., 80, 387-401.
- 1927. <u>Caninia cylindrica</u> (Scouler), and other large Caninias from the Carboniferous Limestone of Ireland. <u>Sci. Proc. Roy. Dub. Soc.</u>, N.S. 18, 373-382.
- M'Coy, F. 1844. Synopsis of the Carboniferous Limestons of Ireland. Dublin.
- Noore, E. W. J. 1946. The Carboniferous goniatite genera <u>Girtyocerss</u> and <u>Eumorphoceras</u>. <u>Proc. Yorks</u>. <u>Geol. Soc.</u>, 25, 387-445.
- _____ 1950. The genus <u>Sudeticeras</u> and its distribution in Lancashire and Yorkshire. <u>Journ. Manc. Geol.</u> <u>Assoc.</u>, 2, 2, 31-80.
- Muir-Wood, H. M. 1928. The British Carboniferous Productidae II. Mem. <u>Geol. Surv.</u>, <u>Pal</u>., III.
- _____ 1930. The classification of the British Carboniferous Brachiopod Subfamily <u>Productinae</u>. <u>Ann. Mag. Nat.</u> <u>Hist.</u>, 10, 5, 100-108.
- Oswald, D. H. 1955. The Carboniferous Rocks between the Ox Mountains and Donegal Bay. Q.J.G.S., 111, 167-186.

Padget, P. 1952. The Geology of the Clogher-Slieve Beagh Area, /Co. Tyrone.

(101)

Co. Tyrone. <u>Sci. Proc. Roy. Dub. Soc.</u>, N.S., 26, 63-83.

- <u>1953.</u> The Stratigraphy of Cuilcagh, Ireland. <u>Geol.</u> <u>Mag.</u>, 90, 17-26.
- Reynolds, S. H. 1935. "The Carboniferous Limestone Series (Avonian) of the Avon Gorge" by Arthur Vaughan. Revised with certain additional sections. <u>Proc. Bristol. Nat. Soc.</u>, 4, 8, 29-90.
- Simpson, I. M. 1953. <u>Daviesiella destinezi</u> (Vaughan), a Lower Carboniferous Index Fossil in North-West Ireland. <u>Geol. Mag.</u>, 90, 193-200.
 - _____ 1954. The Lower Carboniferous Stratigraphy of the Omagh Syncline, Northern Ireland. Q.J.G.S., 110, 391-408.
- Smith, S. 1913. On the genus Aulophyllum. <u>Q.J.G.S</u>., 69, 51-77.
- Symes, R. G. 1872. Explanatory Memoir to accompany Sheet 75 of the Maps of the Geological Survey of Ireland. Dublin.

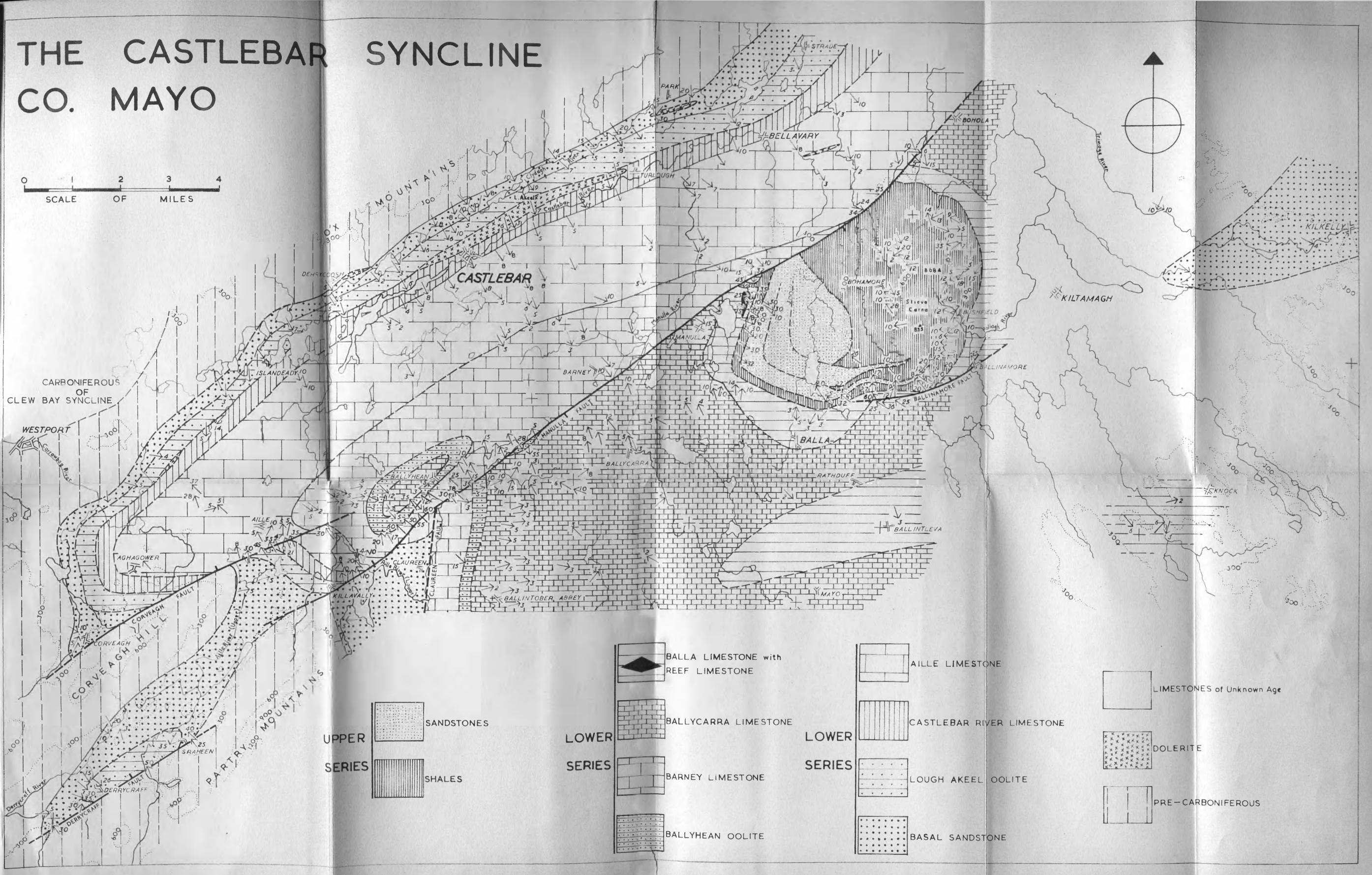
Thomas, T. 1914. The British Carboniferous Productidae I. <u>Mem. Geol. Surv.</u>, <u>Pal</u>., I.

- Turner, J. S. 1952. The Lower Carboniferous Rocks of Ireland. Liv. and Manc. Geol. Journ., I, 1(for 1951), 113-147.
- Vaughan, A. 1905. The Paleontological Sequence in the Carboniferous Limestone of the Bristol Area. <u>Q.J.G.S.</u>, 61, 181-307.
- Wilkinson, S. B. and Cruise, R. J. 1874. Explanatory Memoir to accompany Sheets 76 and 77 of the Maps of the Geological Survey of Ireland. Bublin.

/Wood, A.

(102)

Wood, A. 1941. "Algal Dust" and the Finer-grained Varieties of Carboniferous Limestone. <u>Geol. Mag.</u> 78, 17-26.



THE GEOLOGY OF THE CASTLEBAR SYNCLINE. CO. MAYO.

by

JOHN E. BRINDLE.

SUMMARY

The Castlebar syncline of Carboniferous rocks lies in the southern half of County Mayo, Eire, and forms a variably pitching downfold between the Ox Mountains anticline and an echeloned extension of the Curlew Mountains anticline. The area mapped extends from the village of Strade in the north to an east-west line running a little south of the town of Mayo, and also includes the Carboniferous rocks of the upper valleys of the Aille and Derrycraff Rivers, west of the Partry Mountains. The area as a whole is low-lying, the greater part being less than 300 feet above sea level. The sandstones and shales of the highest beds form two north-and-south ridges in the eastcentral part of the area, the eastern ridge, which rises to over 800 feet above sea level, being the highest ground of the area.

The Carboniferous strata rest unconformably on a basement of Dalradian schists, Silurian schists and schistose grits, and pebbly red sandstones and conglomerates of the Old Red Sandstone period.

The following succession of Carboniferous rocks has been established:

(1)

	14. Sandstone 200 to 0 feet.	LOWER
	13. Shale 0 to 350 feet.	NAMURIAN
UPPER	12. Sandstone 300 to 0 feet.	AND
SERIES	11. Shale 0 to 350 feet.	UPPER
	10. Sandstone 240 to 0 feet.	BOLLANDIAN
	9. Shale 100 to 400 feet.	
	DISCONFORMITY	
	8. Balla Limestone (including reef limestones) 200 feet.	
	7. Ballycarra Limestone 550 feet.	
	6. Ballyhean Oolite 80 feet.	CARBONIFEROUS
LOWER	5. Barney Limestone 300 feet.	LIMESTONE
SERIES	4. Aille Limestone 450 feet.	(VISEAN)
	3. Castlebar River Limestone 160 feet.	
	2. Lough Akeel Oolite 150 feet.	
	1. Basal Sandstone 80 to 150 feet.	

The fossils of the Basal Sandstone are confined to the upper-Fossils are scarce in the two Oolites and in the most beds. fine-grained, shaly Castlebar River Limestone. The Aille, Barney, and Ballycarra Limestones are crinoidal limestones having a rich coral-brachiopod fauna throughout, that of the Aille Limestone indicating a CoS1 age for that part of the succession. Typical S, zone fossils are present in the upper levels of the Barney Limestone and in the lower beds of the Ballycarra Limestone. The uppermost 150 feet of Ballycarra Limestone, together with the Balla Limestone (a shallow-water deposit of calcite-mudstones, colites, "mud-pellet" rocks and thin shales, contain a D zone fauna, as do the reef limestones.

In the west of their outcrop, with the exception of the shales and mudstones of the lowest group, the whole thickness /of the

(2)

of the Upper Series is made up of unfossiliferous sandstones divisible into three groups. Each sandstone group thins eastwards, and the sandstones finally divide into three distinct beds with intervening shales. Each sandstone group shows a gradual eastward diminution in grain-size. In the east of the outcrop the full thickness is made up of black shales, mudstones and rare siltstones.

The shales and mudstones have a sparse fauna of goniatites and lamellibranchs. Goniatites collected from the lowermost 200 feet of shales, both in the east and west of the outcrop indicate an Upper Bollandian (P_2) age for the containing beds. About 250 feet above the base of the shales low E_1 zone goniatites were collected from an exposure in the north of the outcrop. No fossils were found at any higher horizons and the age of the upper beds remains uncertain.

The rocks of the area are folded into a series of major and minor folds. The fold axes generally have an ENE.-WSW. or NE.-SW. trend, except in the south of the area, just east of the Partry Mountains, where the fold axes swing round to a N.-S. direction, paralleling the axis of the Partry Mountains.

Five major normal faults are present. Of these, four have the general ENE.-WSW. or NE.-SW. trend. The fifth, in the district east of the Partry Mountains referred to above, is a N.-S. fault.

Except in the neighbourhood of the faults, dips generally are slight, ranging up to 10 degrees in the Lower Series, where these crop out, and up to 20 or 25 degrees on the outcrop of the Upper Series.

The geological history of the area begins with a mid-Avonian marine transgression, noted elsewhere in North-Western Ireland. /The rocks

(3)

The rocks of the Lower Series were laid down under open-sea. fairly shallow-water conditions. During Mid-Visean times conditions became temporarily even more shallow, when the Ballyhean Oolite was deposited. At about this time the shallowwater Calp Sandstone was being laid down elsewhere in North-Western Ireland. The cross-bedded nature and rapidly fluctuating grain-size of the highest beds of the Ballycarra Limestone are an indication of shallow-water conditions. The deposition of the Balla Limestone, a shallow-water sediment ith mud-pellet rocks and fine-grained colites in addition to the very fine-grained black calcite-mudstones, and a development of reef limestone north-east of Manulla, brought to a close conditions of calcareous sedimentation. Though no marked angular unconformity is apparent the lowermost shale of the Upper Series rests with an abrupt junction on the Balla Limestone.

Apart from the glacial deposits, (mainly boulder clay), and the extensive developments of peat - both of which obscure the nature of the underlying rocks in some parts of the area no deposits younger than Carboniferous exist in the area.

Five non-transgressive sills of olivine dolerite, which may be of either Permo-Carboniferous or Tertiary age, are intruded into the rocks of the Lower Series near the northern edge of the syncline.

(4)